Factual Report – Attachment 6

METEOROLOGY

ERA19FA188

The following Graphical Forecasts for Aviation (GFA)¹ images are the exact images and text that would have been made available to the accident pilot had they received a Leidos or ForeFlight weather briefing before departure or if the accident pilot checked the GFA products on the aviationweather.gov website.

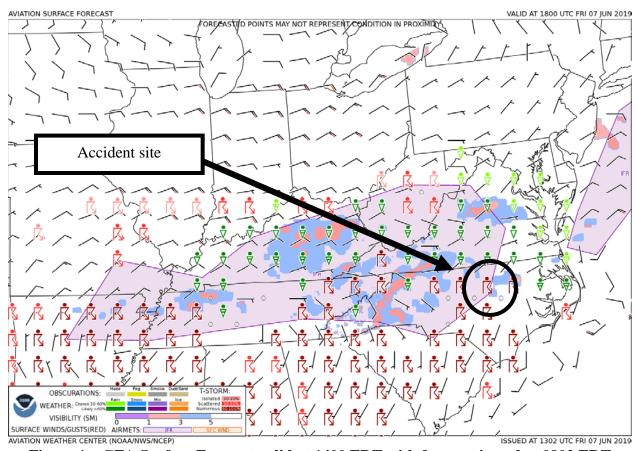


Figure 1 – GFA Surface Forecast valid at 1400 EDT with forecast issued at 0902 EDT

¹ For more information on the GFA please see: http://aviationweather.gov/gfa

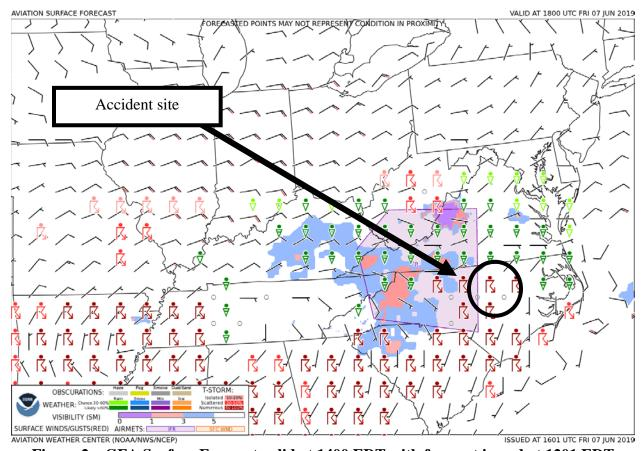


Figure 2 – GFA Surface Forecast valid at 1400 EDT with forecast issued at 1201 EDT

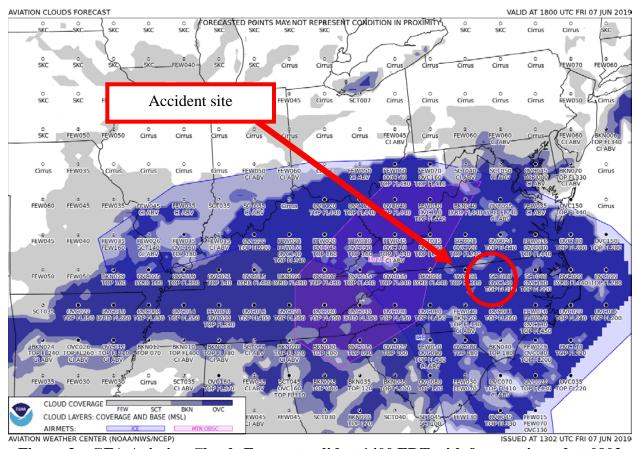


Figure 3 – GFA Aviation Clouds Forecast valid at 1400 EDT with forecast issued at 0902 EDT

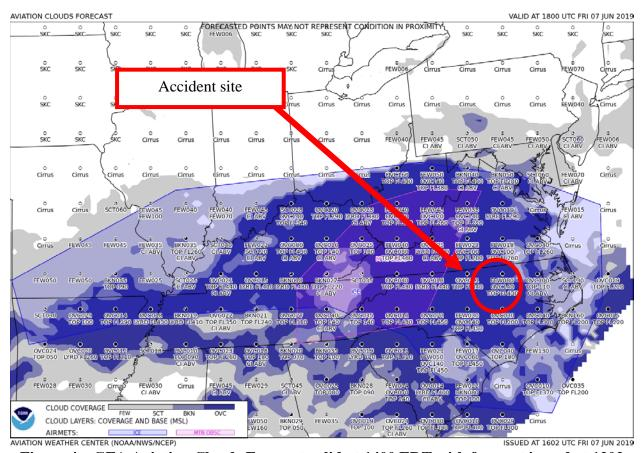


Figure 4 – GFA Aviation Clouds Forecast valid at 1400 EDT with forecast issued at 1202 EDT