Specialist's Report – Attachment 1

METEOROLOGY

ERA22FA014

The following Graphical Forecasts for Aviation (GFA)¹ images are the exact images and text that would have been made available to the accident pilot had they received a Leidos or ForeFlight weather briefing before departure or if the accident pilot checked the GFA products on the aviationweather.

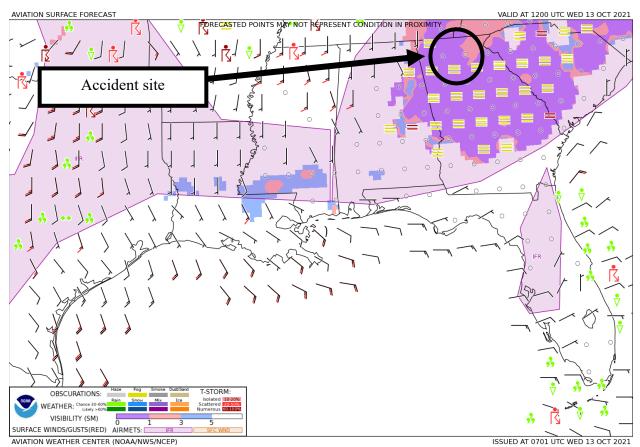


Figure 1 – GFA Surface Forecast valid at 0800 EDT with forecast issued at 0301 EDT.

¹ For more information on the GFA please see: <u>http://aviationweather.gov/gfa</u>

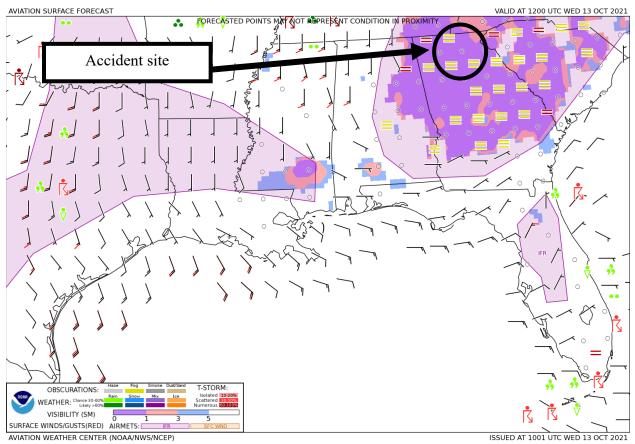


Figure 2 – GFA Surface Forecast valid at 0800 EDT with forecast issued at 0601 EDT.

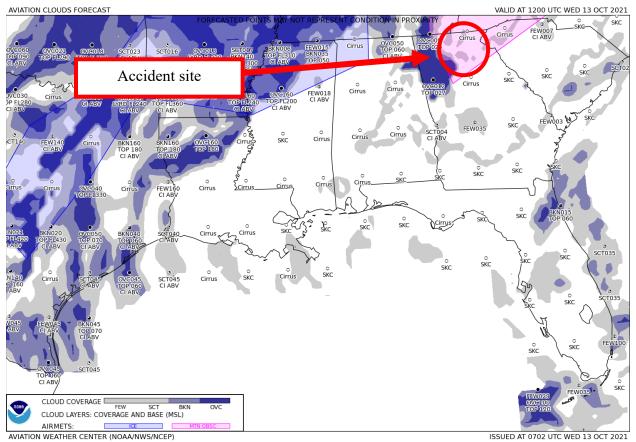


Figure 3 – GFA Aviation Clouds Forecast valid at 0800 EDT with forecast issued at 0302 EDT.

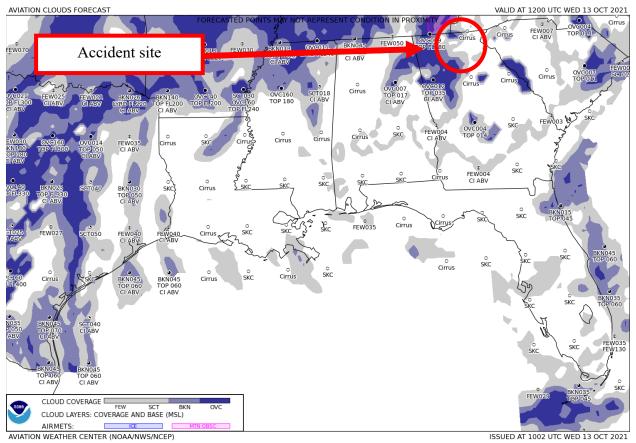


Figure 4 – GFA Aviation Clouds Forecast valid at 0800 EDT with forecast issued at 0602 EDT.