## WPR22FA210

## METEOROLOGY

Specialist's Factual Report - Attachment 1 September 22, 2022 The following Graphical Forecasts for Aviation (GFA)¹ images are the exact images and text that would have been made available to the accident pilot had they received a Leidos or ForeFlight weather briefing before departure or if the accident pilot checked the GFA products on the aviationweather.gov website.

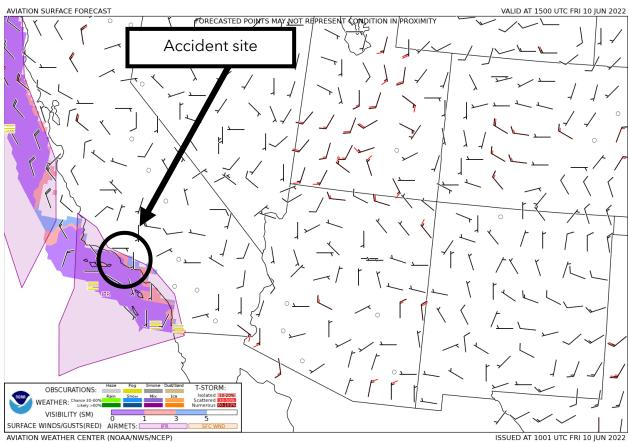


Figure 1. GFA Surface Forecast valid at 0800 PDT with forecast issued at 0301 PDT.

METEOROLOGY ATTACHMENT 1

<sup>&</sup>lt;sup>1</sup> For more information on the GFA please see: <a href="http://aviationweather.gov/gfa">http://aviationweather.gov/gfa</a>

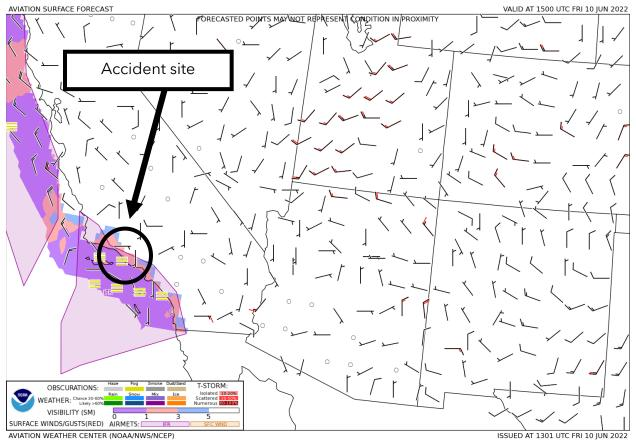


Figure 2. GFA Surface Forecast valid at 0800 PDT with forecast issued at 0601 PDT.

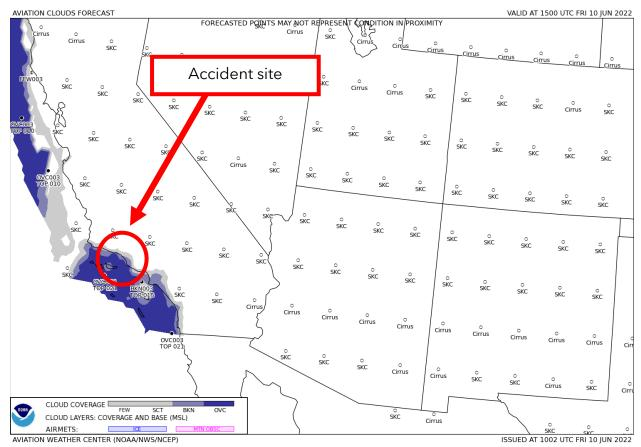


Figure 3. GFA Aviation Clouds Forecast valid at 0800 PDT with forecast issued at 0302 PDT.

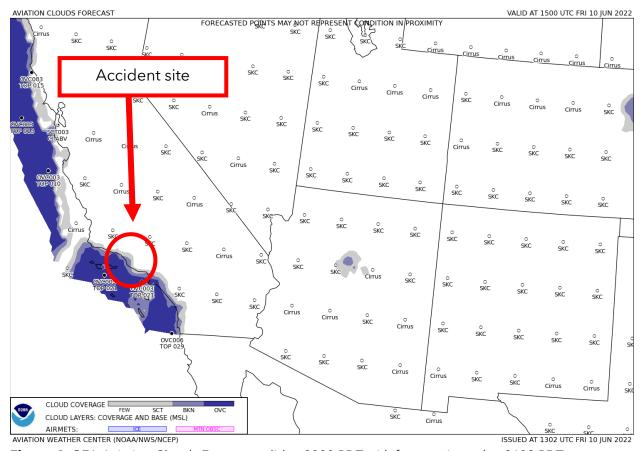


Figure 4. GFA Aviation Clouds Forecast valid at 0800 PDT with forecast issued at 0602 PDT.