

Photo 1 – Main Wreckage – Courtesy of AIG




Photo 2 – Left Side View of Main Wreckage – Courtesy of AIG



Photo 3 – Front View of Main Wreckage – Courtesy of AIG



Photo 4 – Close Up View of Nose Section With Antenna Tower in Background – Courtesy of AIG



Photo 5 – Right Side View of Main Wreckage and Portion of Antenna Tower – Courtesy of AIG



Photo 6 – Right Rear View of Wreckage – Courtesy of AIG




Photo 7 – Close Up View of Right Rear – Courtesy of AIG




Photo 8 – Close Up of Portion of Antenna Tower Embedded in Right Wing – Courtesy of AIG



Photo 9 – GPS Antenna Tower – Courtesy of FAA