


Highway Factors Photographs


Phoenix, Arizona

HWY21MH008

(11 pages)




Highway Photo 1- This photo shows SR Loop 202 exit from I-10.




Highway Photo 2 – This photo shows the overhead Dynamic Message Sign (DMS) on SR Loop 202 eastbound near mile marker 1.75, approximately 2.25 miles from the crash location.



Highway Photo 3 – Close-up view of DMS at mile marker 1.75 on eastbound Loop 202.




Highway Photo 4 – View of advance exit 4 sign on SR Loop 202 eastbound, approximately ½ mile from the exit ramp.



Highway Photo 5 – View of exit 4 ramp on eastbound SR Loop 202.




Highway Photo 6 – View of advance exit sign for Priest drive exit where the Traffic Incident Management area was located closing the eastbound Loop 202 lanes.



Highway Photo 7-View of the exit 4 sign on SR Loop 202 eastbound with the crash location in the background near the second overhead DMS.



Highway Photo 8 – View of impact area on SR Loop 202 eastbound in the right-hand eastbound lane with the DMS in the background of the photo.



Highway Photo 9 – View of advance exit sign for exit 6 Priest Dr., approximately ½ mile from the beginning of the exit ramp on eastbound Loop 202.



Highway Photo 10 - View of ramp for exit 6 Priest Dr on eastbound Loop 202. where the police had closed the lanes for a Traffic Incident Management area to search for evidence of a shooting.