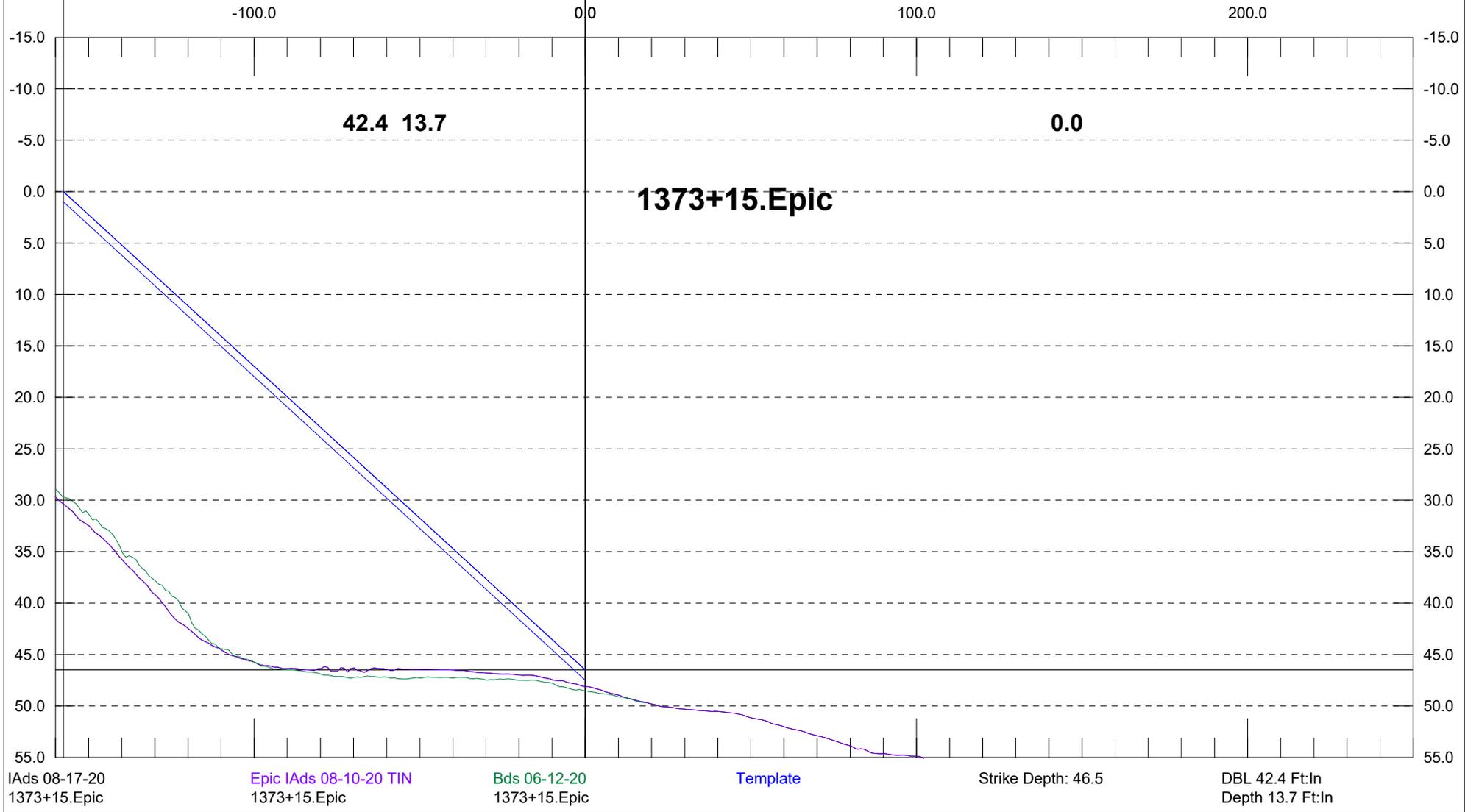


X: 1318749.9      1373+15.Epic      Length: 157.6      Azimuth: 12.5      X: 1318783.9

Y: 17186823.8      Y: 17186977.6

DBL -157.6      0.0  
 Tmp 0.0      46.5  
 1 30.4      48.1  
 2 30.4      48.1  
 3 29.7      48.5

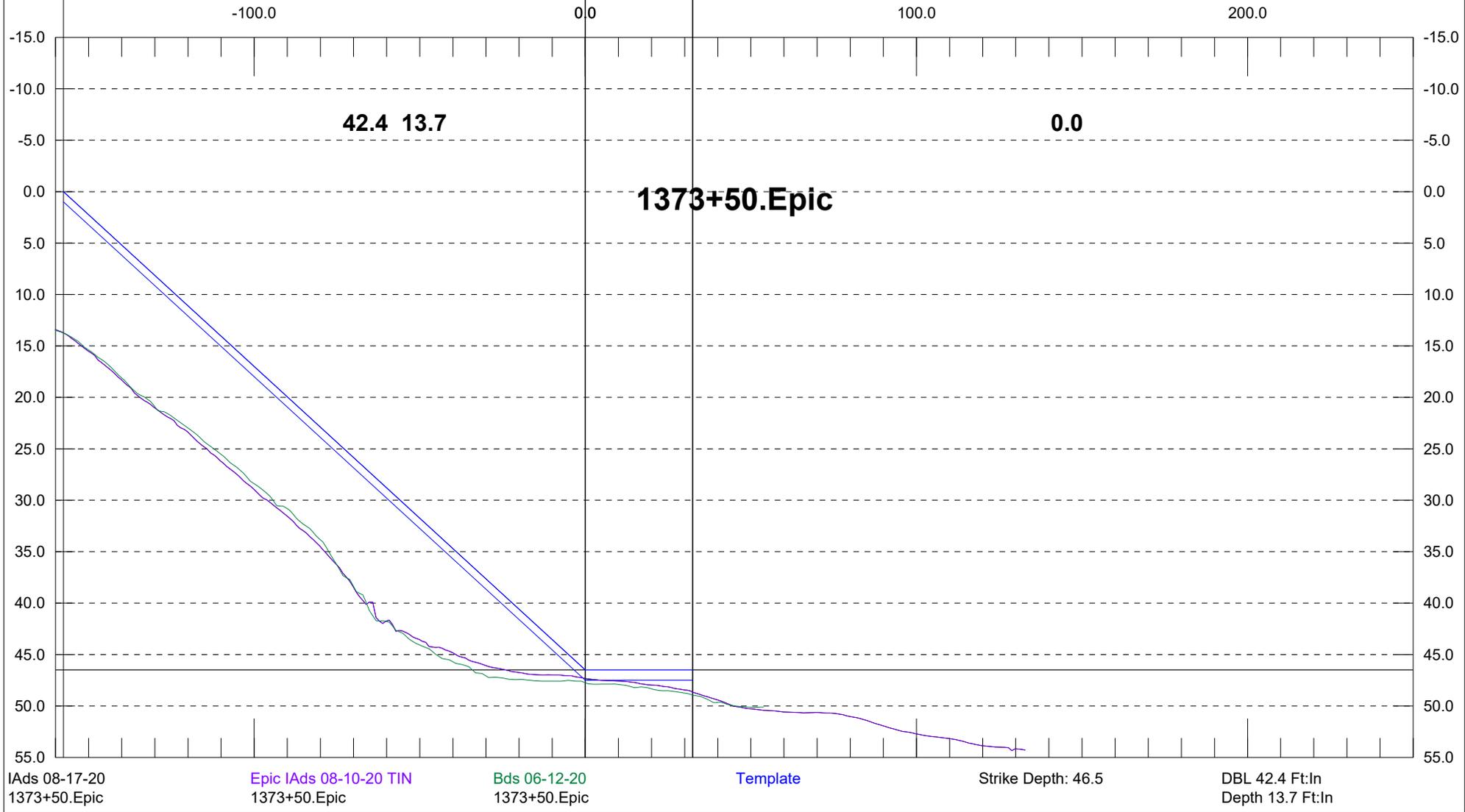


Sheet 1 Of 33	IAds 08-17-20	Epic IAds 08-10-20 TIN	Bds 06-12-20
Project			
Job			
Area			
Surveyor			
Date			
File	1373+15.Epic IAds 08-17-20 TIN	1373+15.Epic IAds 08-10-20 TIN	1373+15.Epic Bds 06-12-20 Hydro and RTK TIN B

X: 1318708.3      1373+50.Epic      Length: 190.0      Azimuth: 12.5      X: 1318749.4

Y: 17186799.8      Y: 17186985.3

DBL	-157.6	0.0	32.4
Tmp	0.0	46.5	46.5
1	13.7	47.3	48.6
2	13.7	47.3	48.6
3	13.7	47.7	48.9

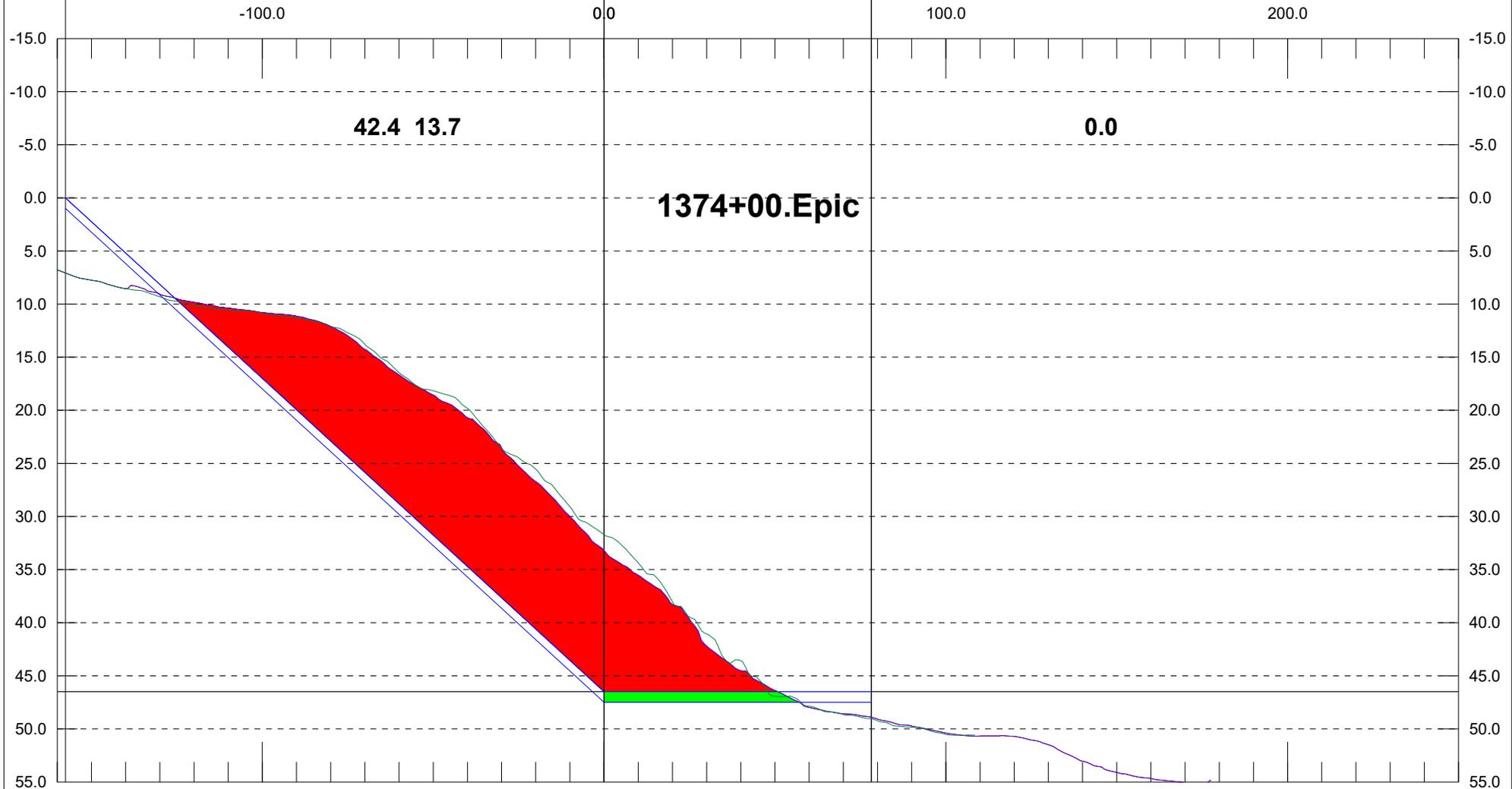


Sheet 2 Of 33	IAds 08-17-20	Epic IAds 08-10-20 TIN	Bds 06-12-20
Project			
Job			
Area			
Surveyor			
Date			
File	1373+50.Epic IAds 08-17-20 TIN	1373+50.Epic IAds 08-10-20 TIN	1373+50.Epic Bds 06-12-20 Hydro and RTK TIN B

X: 1318649.6      1374+00.Epic      Length: 235.8      Azimuth: 12.5      X: 1318700.5

Y: 17186765.9      DBL      0.0      78.2      Y: 17186996.1

DBL	-157.6	0.0	78.2
Tmp	0.0	46.5	46.5
1	7.1	33.2	48.9
2	7.1	33.2	48.9
3	7.1	31.7	49.1



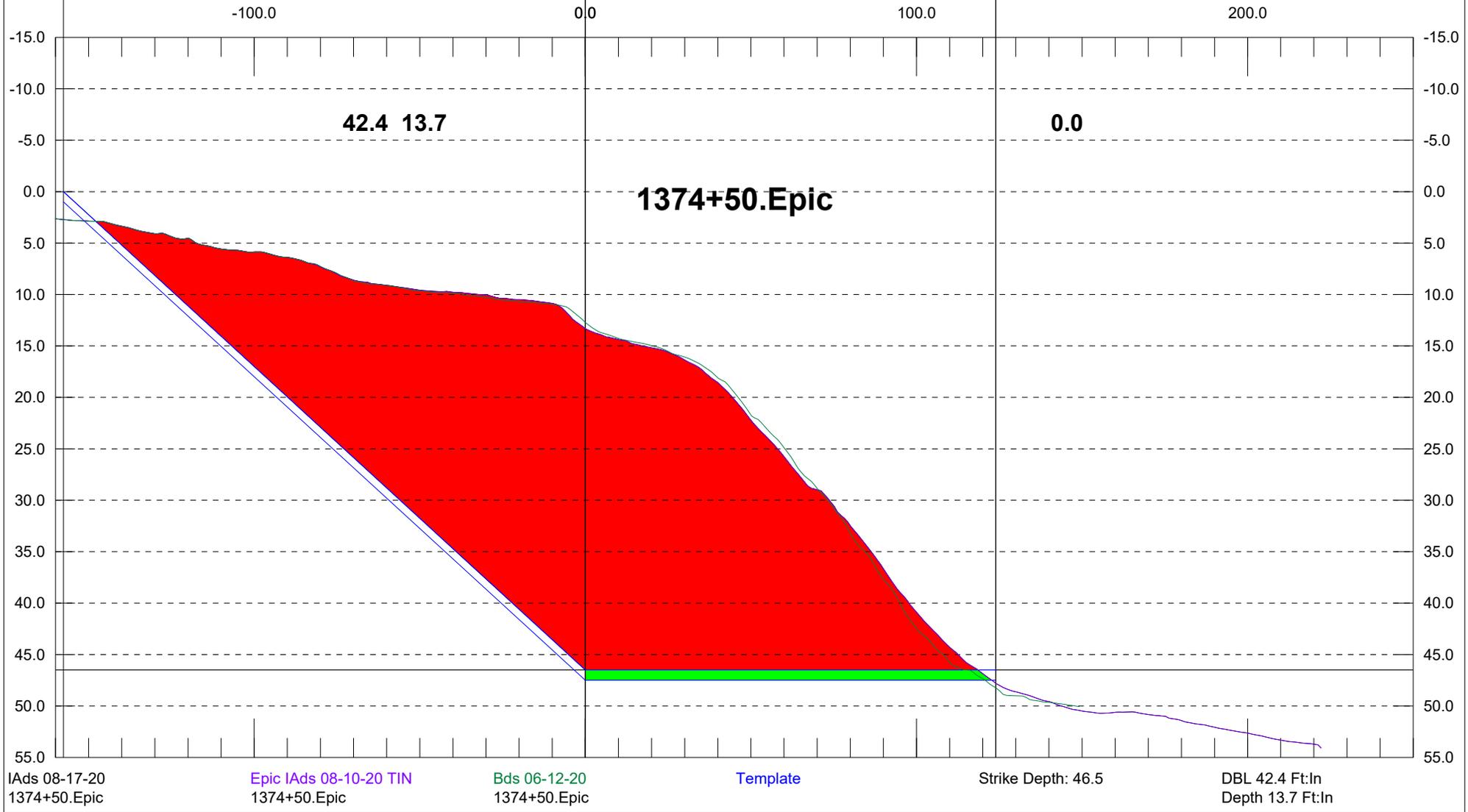
IAds 08-17-20      Epic IAds 08-10-20 TIN      Bds 06-12-20      Template      Strike Depth: 46.5      DBL 42.4 Ft:In  
 1374+00.Epic      1374+00.Epic      1374+00.Epic                Depth 13.7 Ft:In

Sheet 3 Of 33	IAds 08-17-20	Epic IAds 08-10-20 TIN	Bds 06-12-20
Project			
Job			
Area			
Surveyor			
Date			
File	1374+00.Epic IAds 08-17-20 TIN	1374+00.Epic IAds 08-10-20 TIN	1374+00.Epic Bds 06-12-20 Hydro and RTK TIN B

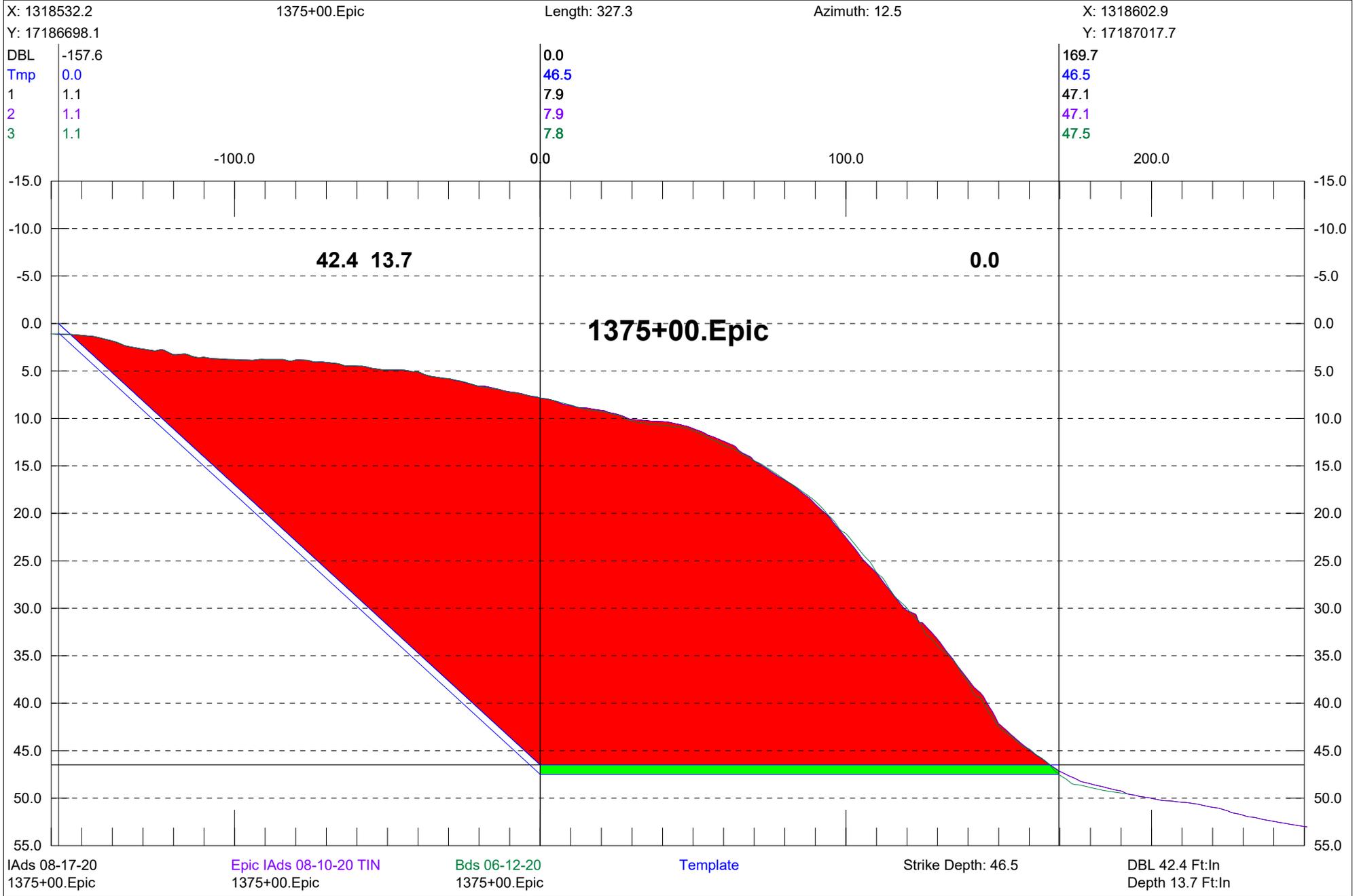
X: 1318590.9      1374+50.Epic      Length: 281.5      Azimuth: 12.5      X: 1318651.7

Y: 17186732.0      DBL -157.6      0.0      123.9

DBL -157.6      0.0      46.5      46.5  
 Tmp 0.0      46.5      47.8  
 1 2.7      13.3      47.8  
 2 2.7      13.3      47.8  
 3 2.7      12.7      48.2



Sheet 4 Of 33	IAds 08-17-20	Epic IAds 08-10-20 TIN	Bds 06-12-20
Project			
Job			
Area			
Surveyor			
Date			
File	1374+50.Epic IAds 08-17-20 TIN	1374+50.Epic IAds 08-10-20 TIN	1374+50.Epic Bds 06-12-20 Hydro and RTK TIN B

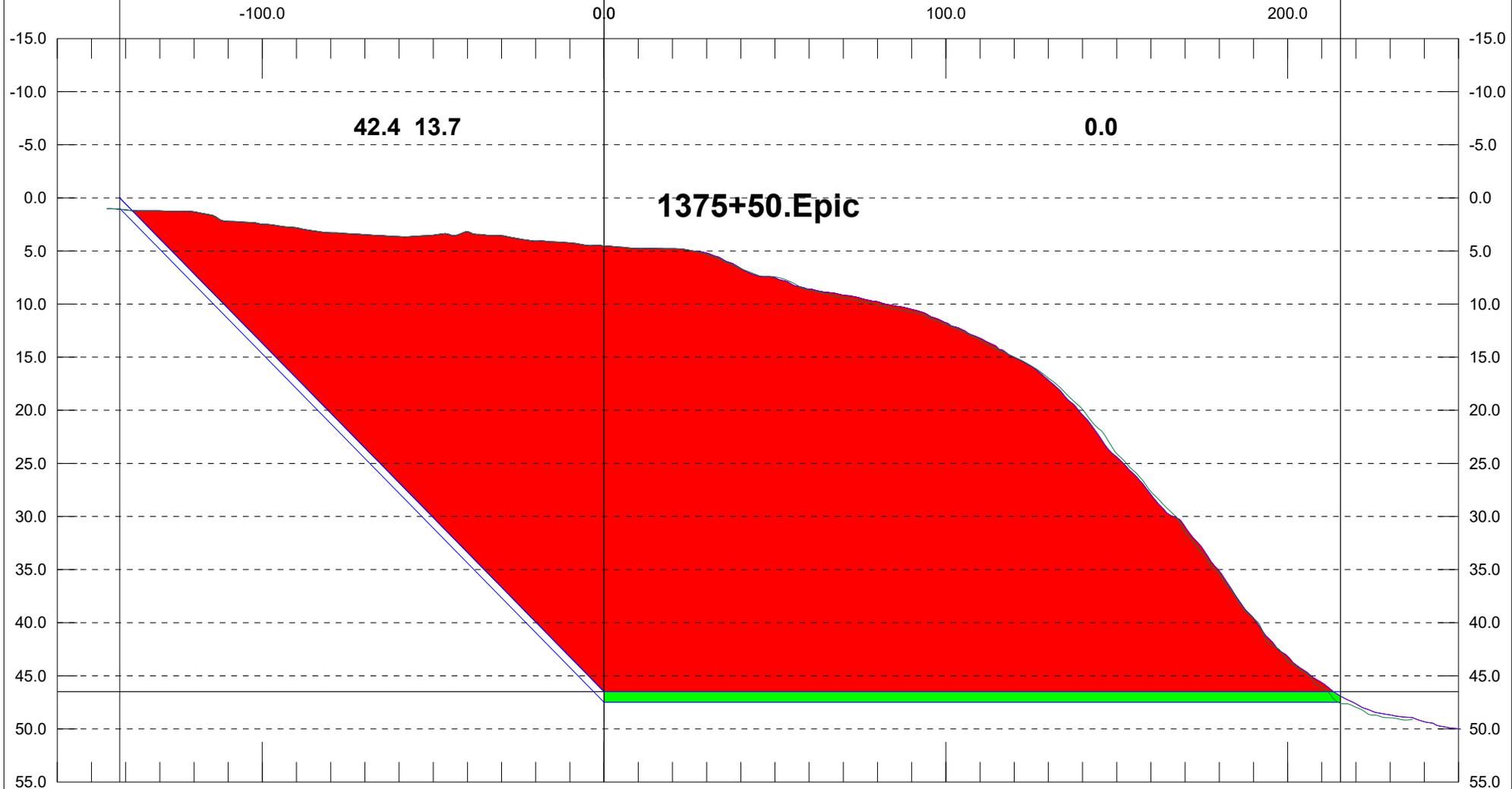


Sheet 5 Of 33	IAds 08-17-20	Epic IAds 08-10-20 TIN	Bds 06-12-20
Project			
Job			
Area			
Surveyor			
Date			
File	1375+00.Epic IAds 08-17-20 TIN	1375+00.Epic IAds 08-10-20 TIN	1375+00.Epic Bds 06-12-20 Hydro and RTK TIN B

X: 1318476.9      1375+50.Epic      Length: 357.2      Azimuth: 12.5      X: 1318554.1

Y: 17186679.7      DBL      0.0      215.4

DBL      -141.7      0.0      215.4  
 Tmp      0.0      46.5      46.5  
 1      1.1      4.5      46.9  
 2      1.1      4.5      46.9  
 3      1.1      4.5      47.6



IAds 08-17-20      Epic IAds 08-10-20 TIN      Bds 06-12-20      Template      Strike Depth: 46.5      DBL 42.4 Ft:In  
 1375+50.Epic      1375+50.Epic      1375+50.Epic                     Depth 13.7 Ft:In

Sheet 6 Of 33	IAds 08-17-20	Epic IAds 08-10-20 TIN	Bds 06-12-20
Project			
Job			
Area			
Surveyor			
Date			
File	1375+50.Epic IAds 08-17-20 TIN	1375+50.Epic IAds 08-10-20 TIN	1375+50.Epic Bds 06-12-20 Hydro and RTK TIN B

X: 1318449.7  
Y: 17186685.7

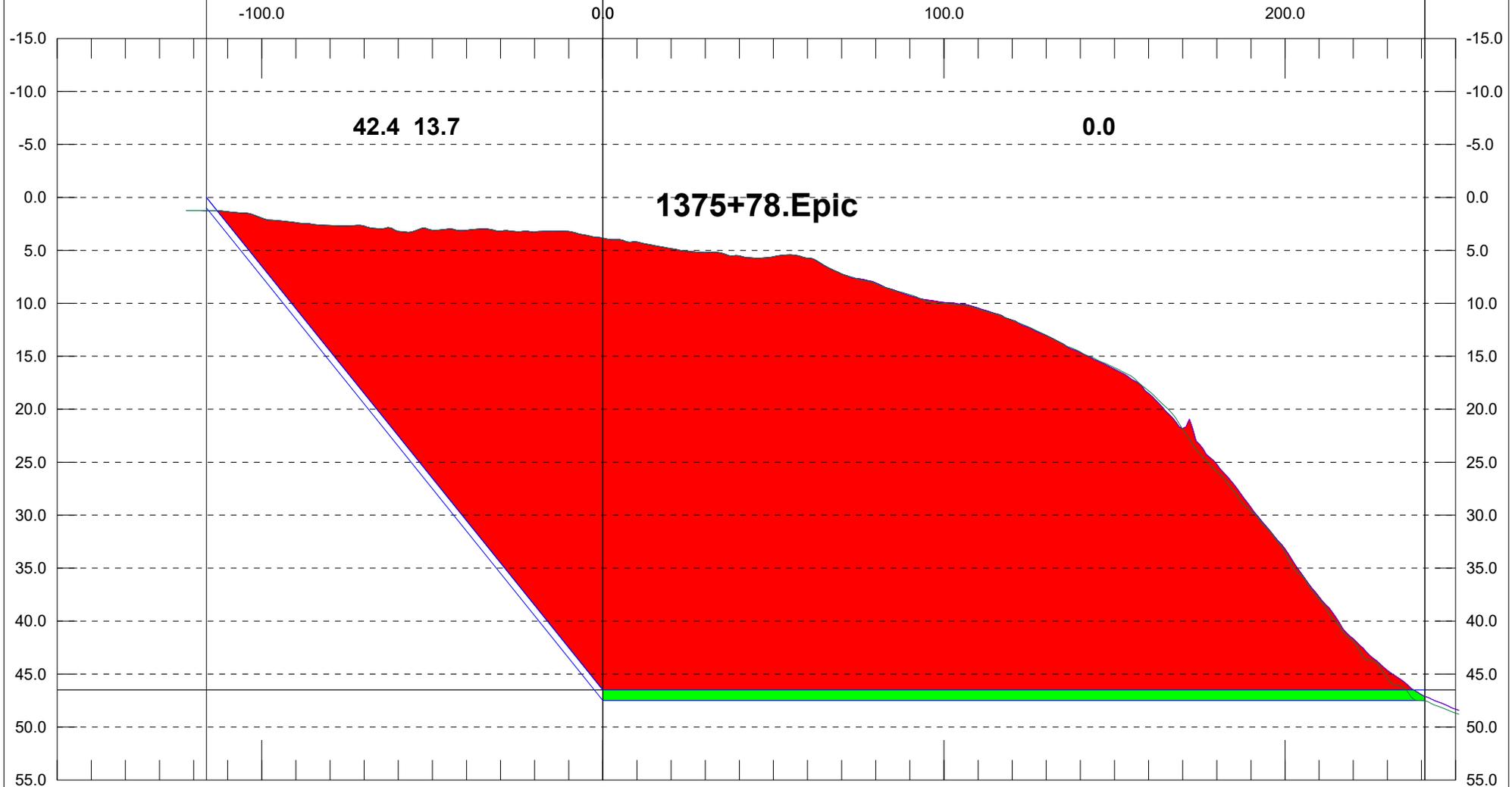
1375+78.Epic

Length: 357.2

Azimuth: 12.5

X: 1318526.8  
Y: 17187034.5

DBL	-116.3	0.0	241.0
1	0.0	46.5	46.5
2	1.3	3.8	47.1
3	1.3	3.8	47.5



IAds 08-17-20 1375+78.Epic      Epic IAds 08-10-20 TIN 1375+78.Epic      Bds 06-12-20 1375+78.Epic      Template      Strike Depth: 46.5      DBL 42.4 Ft:In Depth 13.7 Ft:In

Sheet 7 Of 33	IAds 08-17-20	Epic IAds 08-10-20 TIN	Bds 06-12-20
Project			
Job			
Area			
Surveyor			
Date			
File	1375+78.Epic IAds 08-17-20 TIN	1375+78.Epic IAds 08-10-20 TIN	1375+78.Epic Bds 06-12-20 Hydro and RTK TIN B

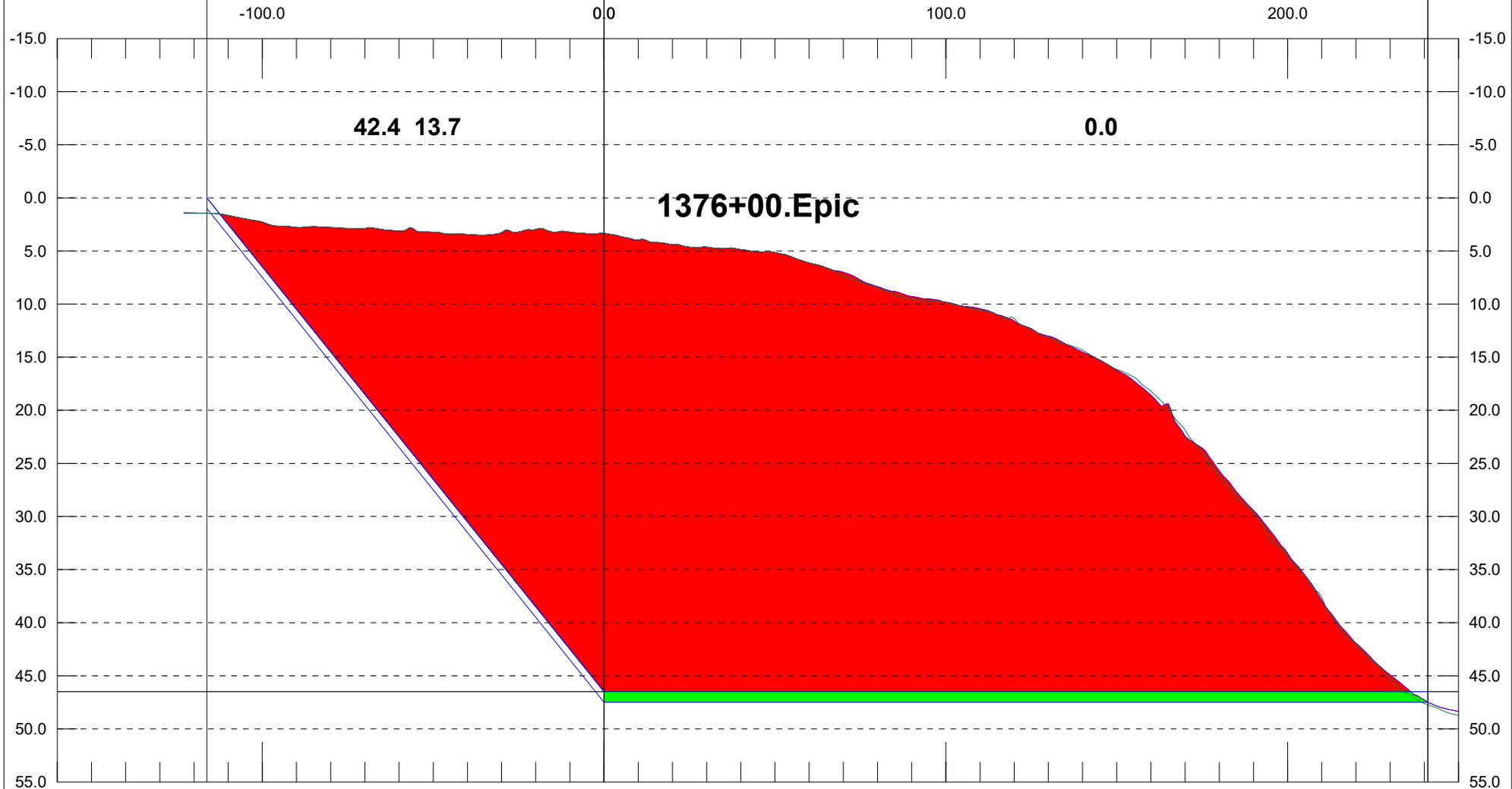
X: 1318428.1      1376+00.Epic      Length: 357.3      Azimuth: 12.5      X: 1318505.3

Y: 17186690.4      DBL      -116.3      0.0      241.0

1      0.0      46.5      46.5

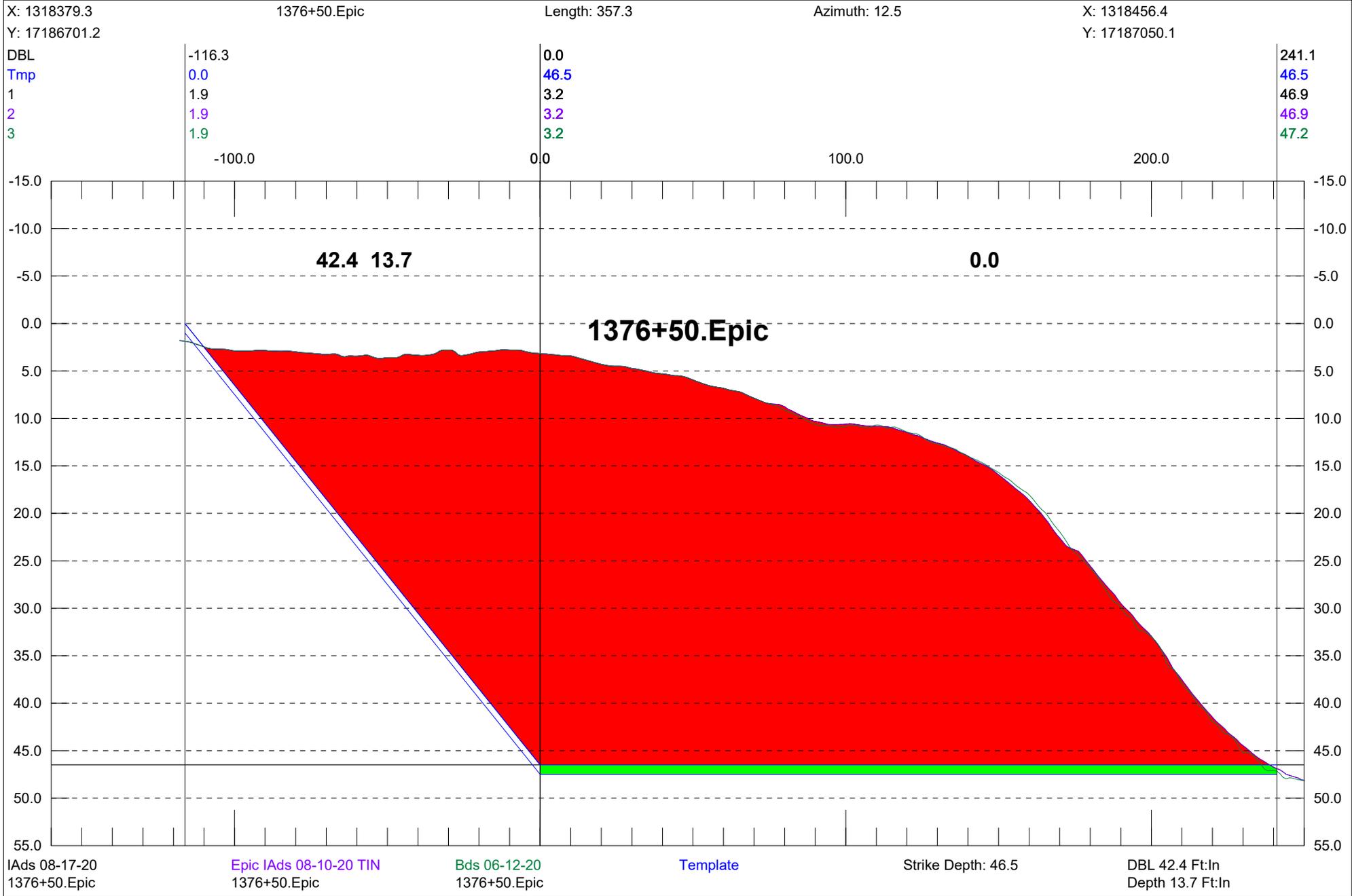
2      1.5      3.3      47.5

3      1.5      3.3      47.7



IAds 08-17-20      Epic IAds 08-10-20 TIN      Bds 06-12-20      Template      Strike Depth: 46.5      DBL 42.4 Ft:In  
 1376+00.Epic      1376+00.Epic      1376+00.Epic                Depth 13.7 Ft:In

Sheet 8 Of 33	IAds 08-17-20	Epic IAds 08-10-20 TIN	Bds 06-12-20
Project			
Job			
Area			
Surveyor			
Date			
File	1376+00.Epic IAds 08-17-20 TIN	1376+00.Epic IAds 08-10-20 TIN	1376+00.Epic Bds 06-12-20 Hydro and RTK TIN B



Sheet 9 Of 33	IAds 08-17-20	Epic IAds 08-10-20 TIN	Bds 06-12-20
Project			
Job			
Area			
Surveyor			
Date			
File	1376+50.Epic IAds 08-17-20 TIN	1376+50.Epic IAds 08-10-20 TIN	1376+50.Epic Bds 06-12-20 Hydro and RTK TIN B

X: 1318330.4      1377+00.Epic      Length: 357.4      Azimuth: 12.5      X: 1318407.6

Y: 17186711.9      DBL      -116.3      0.0      241.2

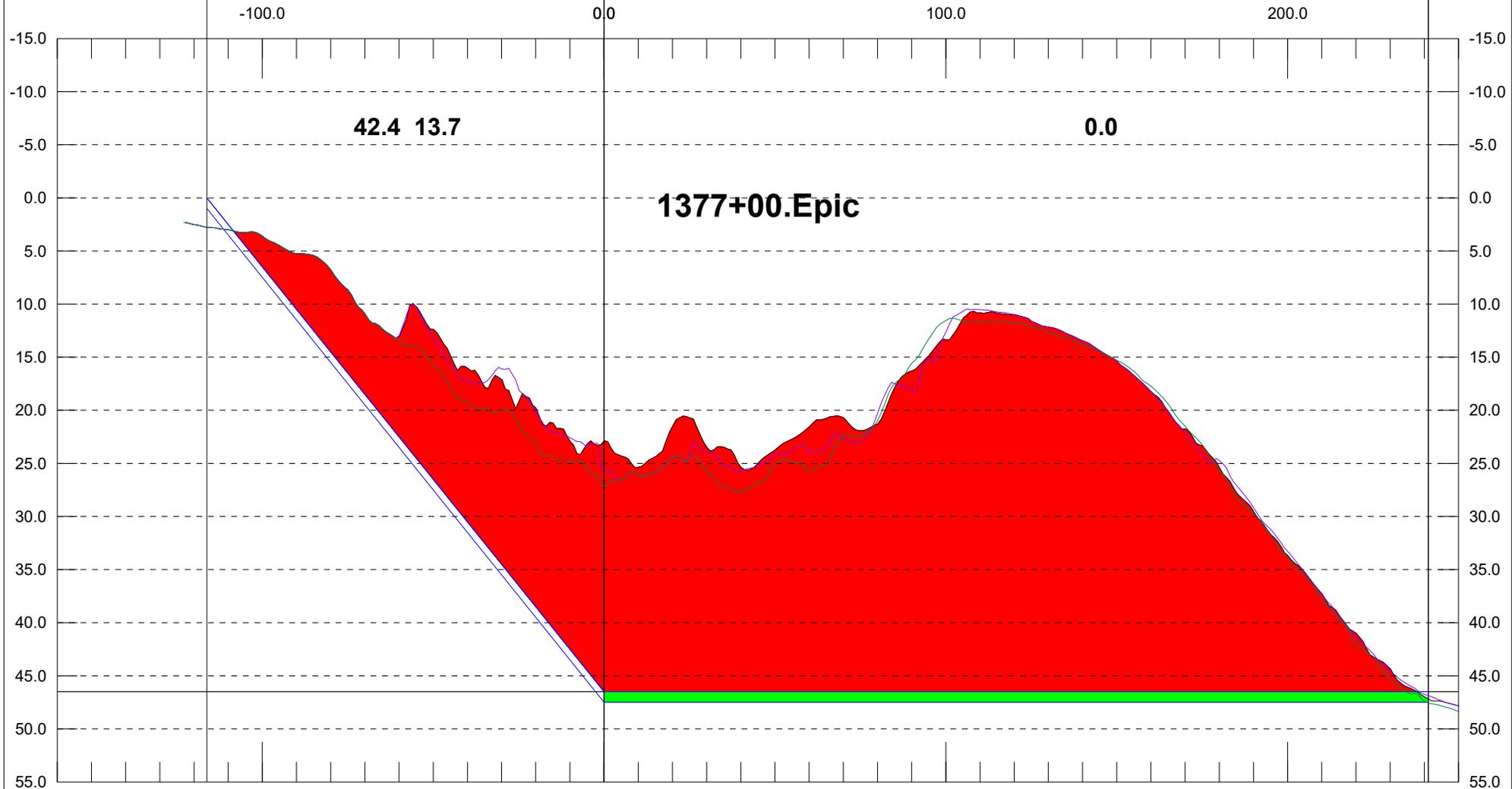
DBL      -116.3      0.0      241.2

Tmp      0.0      46.5      46.5

1      2.8      22.9      47.2

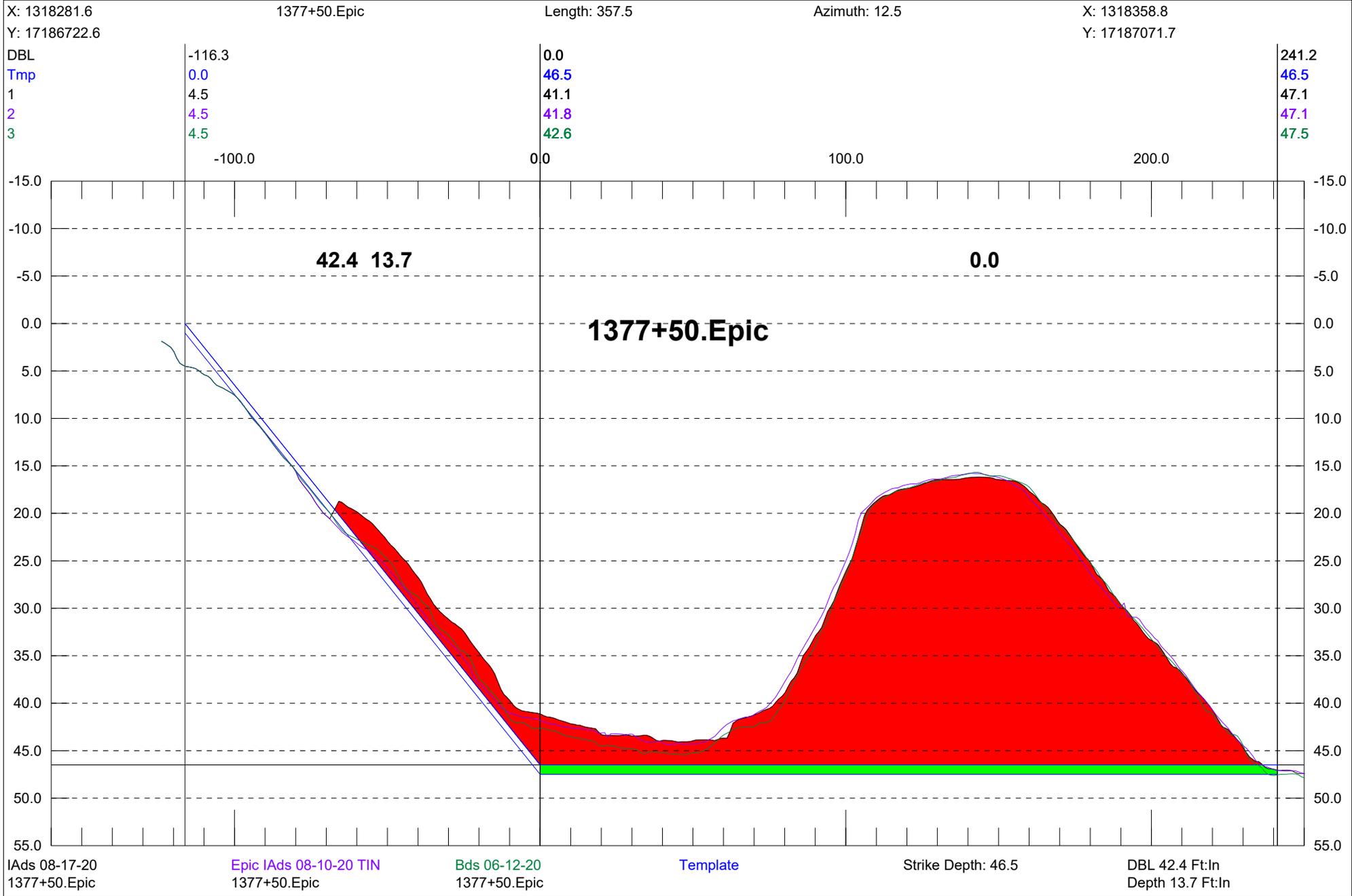
2      2.8      25.5      46.9

3      2.8      27.1      47.6

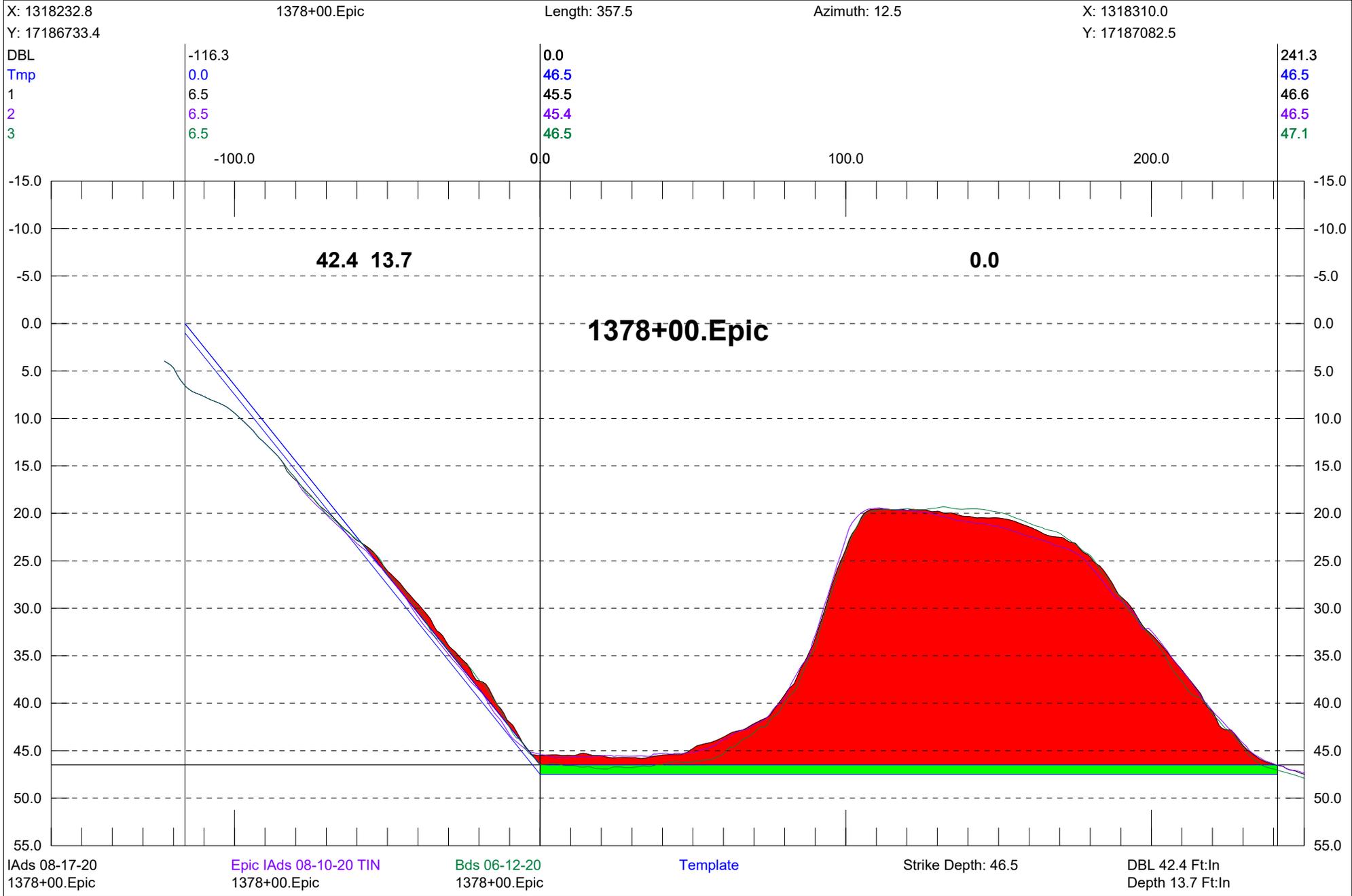


IAds 08-17-20      Epic IAds 08-10-20 TIN      Bds 06-12-20      Template      Strike Depth: 46.5      DBL 42.4 Ft:In  
 1377+00.Epic      1377+00.Epic      1377+00.Epic                Depth 13.7 Ft:In

Sheet 10 Of 33	IAds 08-17-20	Epic IAds 08-10-20 TIN	Bds 06-12-20
Project			
Job			
Area			
Surveyor			
Date			
File	1377+00.Epic IAds 08-17-20 TIN	1377+00.Epic IAds 08-10-20 TIN	1377+00.Epic Bds 06-12-20 Hydro and RTK TIN B



Sheet 11 Of 33	IAds 08-17-20	Epic IAds 08-10-20 TIN	Bds 06-12-20
Project			
Job			
Area			
Surveyor			
Date			
File	1377+50.Epic IAds 08-17-20 TIN	1377+50.Epic IAds 08-10-20 TIN	1377+50.Epic Bds 06-12-20 Hydro and RTK TIN B



Sheet 12 Of 33	IAds 08-17-20	Epic IAds 08-10-20 TIN	Bds 06-12-20
Project			
Job			
Area			
Surveyor			
Date			
File	1378+00.Epic IAds 08-17-20 TIN	1378+00.Epic IAds 08-10-20 TIN	1378+00.Epic Bds 06-12-20 Hydro and RTK TIN B

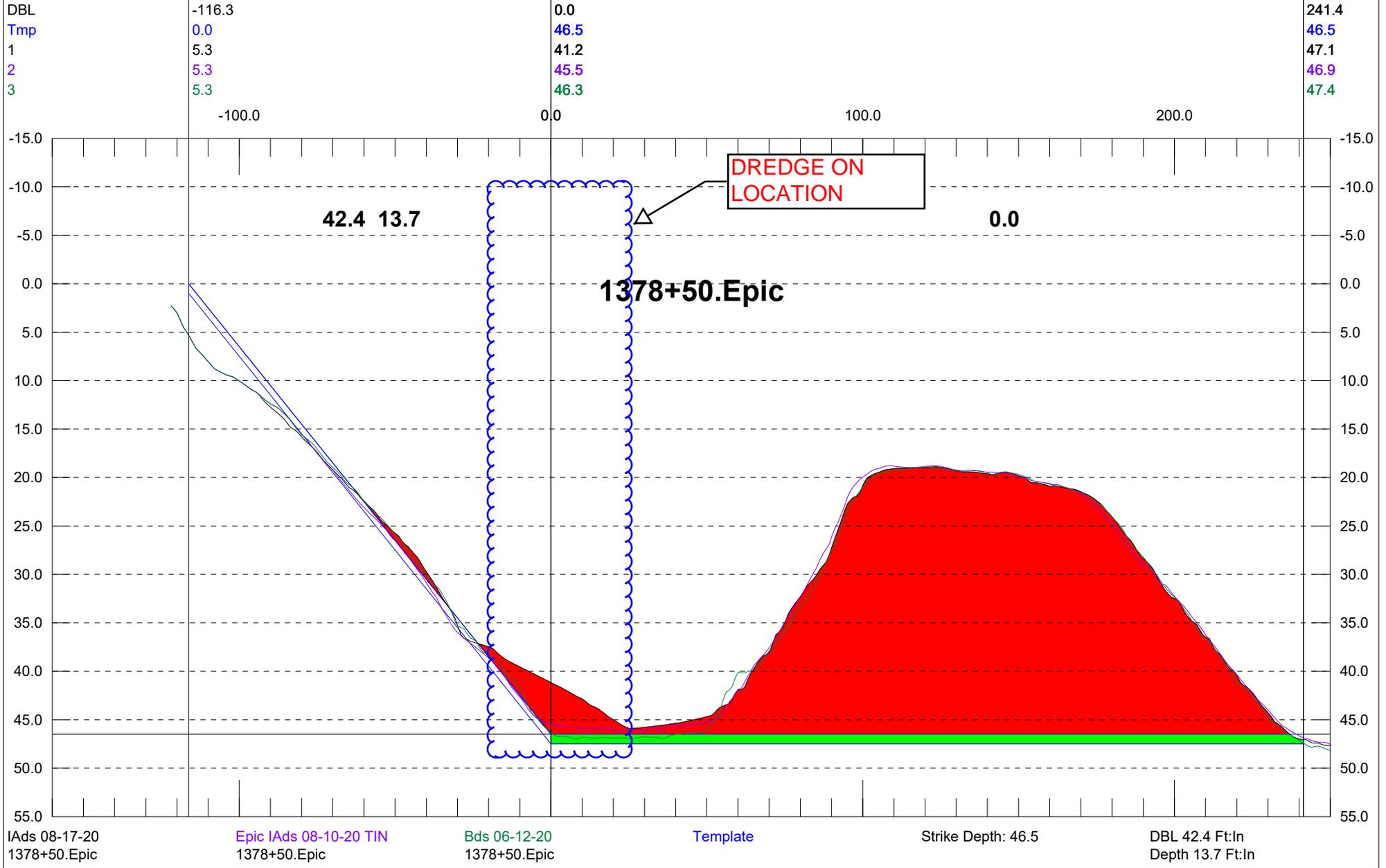
X: 1318183.9  
Y: 17186744.1

1378+50.Epic

Length: 357.6

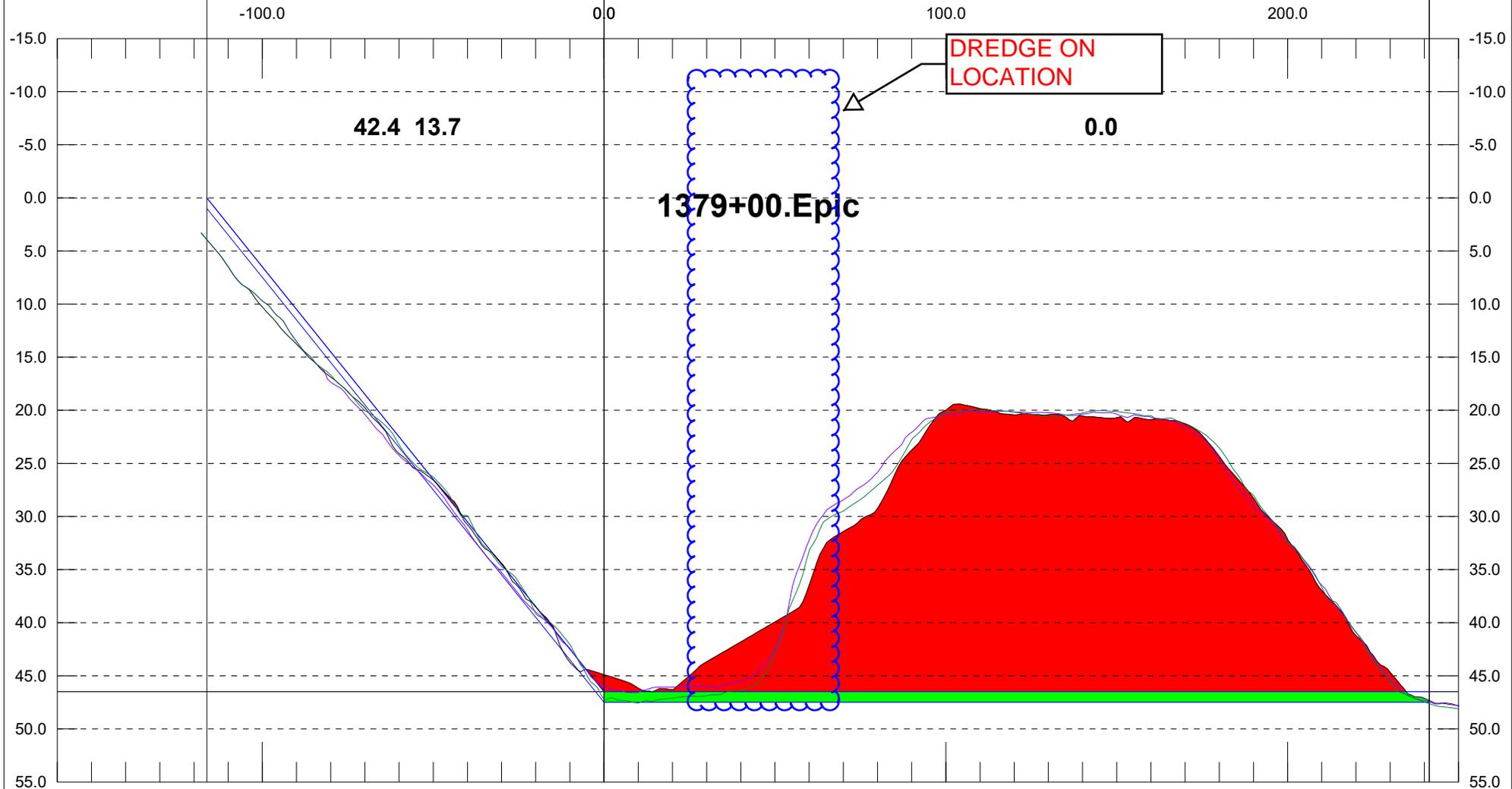
Azimuth: 12.5

X: 1318261.1  
Y: 17187093.3



Sheet 13 Of 33	IAds 08-17-20	Epic IAds 08-10-20 TIN	Bds 06-12-20
Project			
Job			
Area			
Surveyor			
Date			
File	1378+50.Epic IAds 08-17-20 TIN	1378+50.Epic IAds 08-10-20 TIN	1378+50.Epic Bds 06-12-20 Hydro and RTK TIN B

DBL	-116.3	0.0	241.4
1	0.0	46.5	46.5
2	3.9	44.9	47.3
3	3.9	46.0	47.4
		47.2	47.6



IAds 08-17-20      Epic IAds 08-10-20 TIN      Bds 06-12-20      Template      Strike Depth: 46.5      DBL 42.4 Ft:In  
 1379+00.Epic      1379+00.Epic      1379+00.Epic                Depth 13.7 Ft:In

Sheet 14 Of 33	IAds 08-17-20	Epic IAds 08-10-20 TIN	Bds 06-12-20
Project			
Job			
Area			
Surveyor			
Date			
File	1379+00.Epic IAds 08-17-20 TIN	1379+00.Epic IAds 08-10-20 TIN	1379+00.Epic Bds 06-12-20 Hydro and RTK TIN B

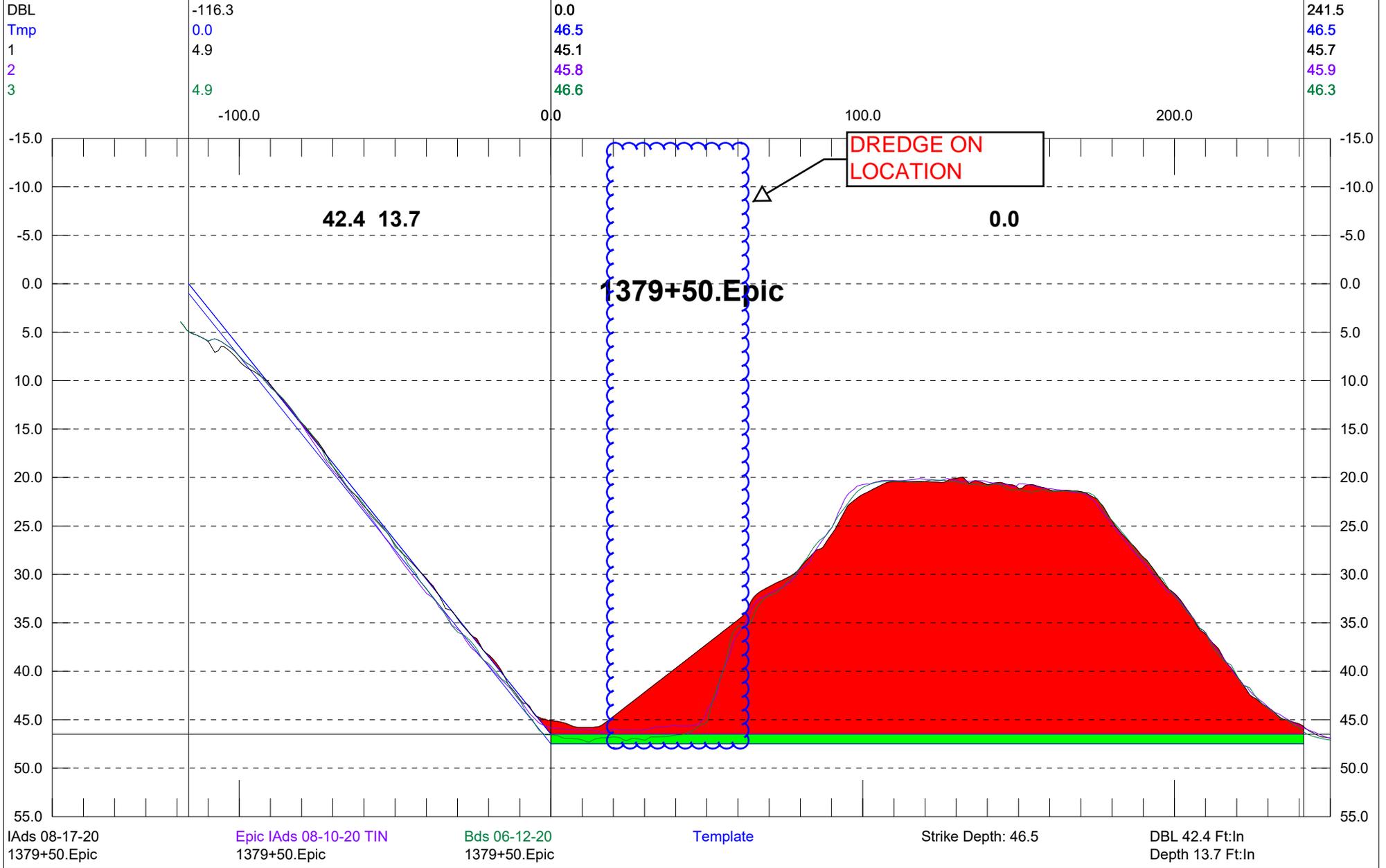
X: 1318086.2  
Y: 17186765.5

1379+50.Epic

Length: 357.8

Azimuth: 12.5

X: 1318163.5  
Y: 17187114.9



IAds 08-17-20  
1379+50.Epic

Epic IAds 08-10-20 TIN  
1379+50.Epic

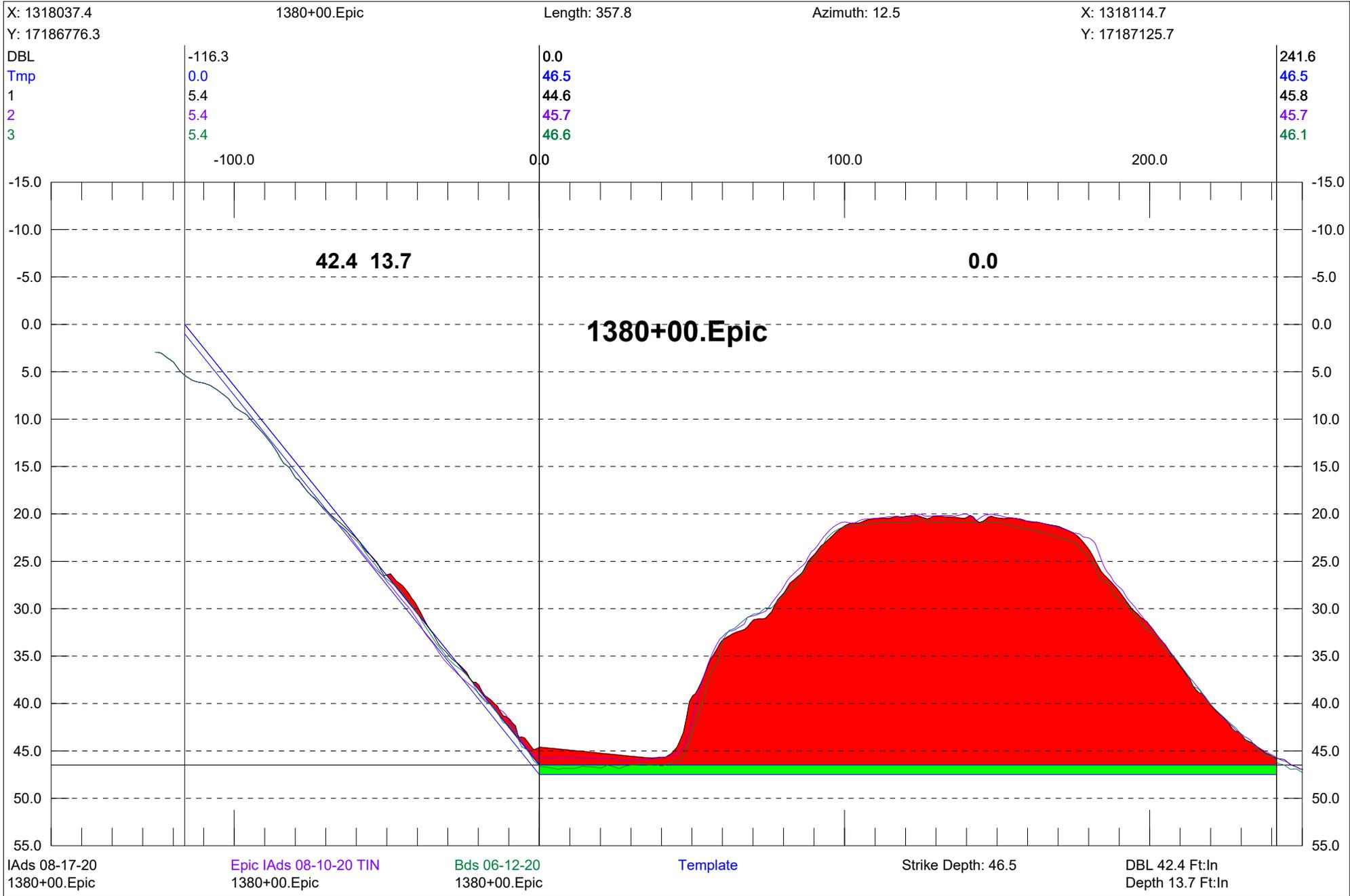
Bds 06-12-20  
1379+50.Epic

Template

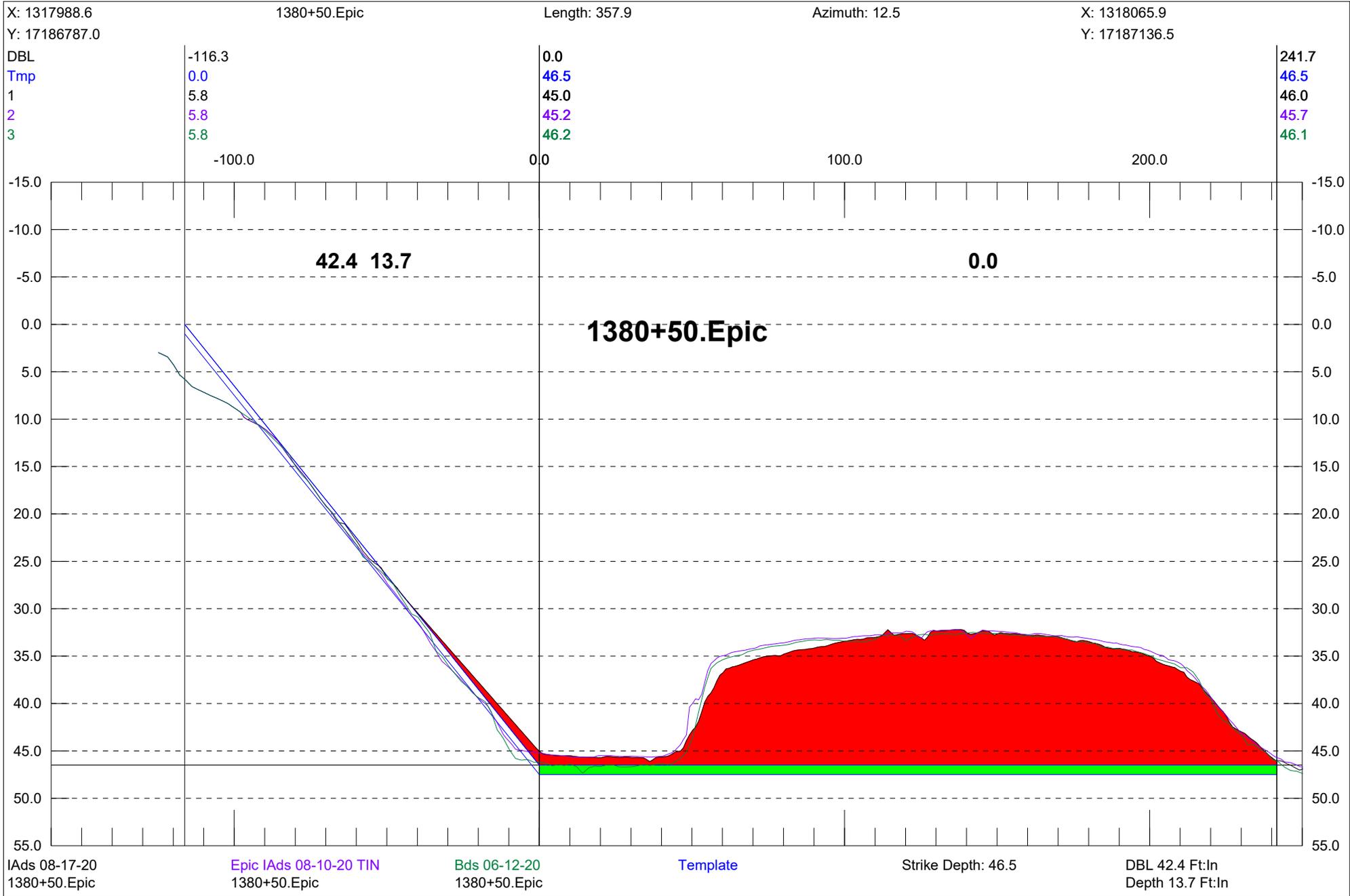
Strike Depth: 46.5

DBL 42.4 Ft:In  
Depth 13.7 Ft:In

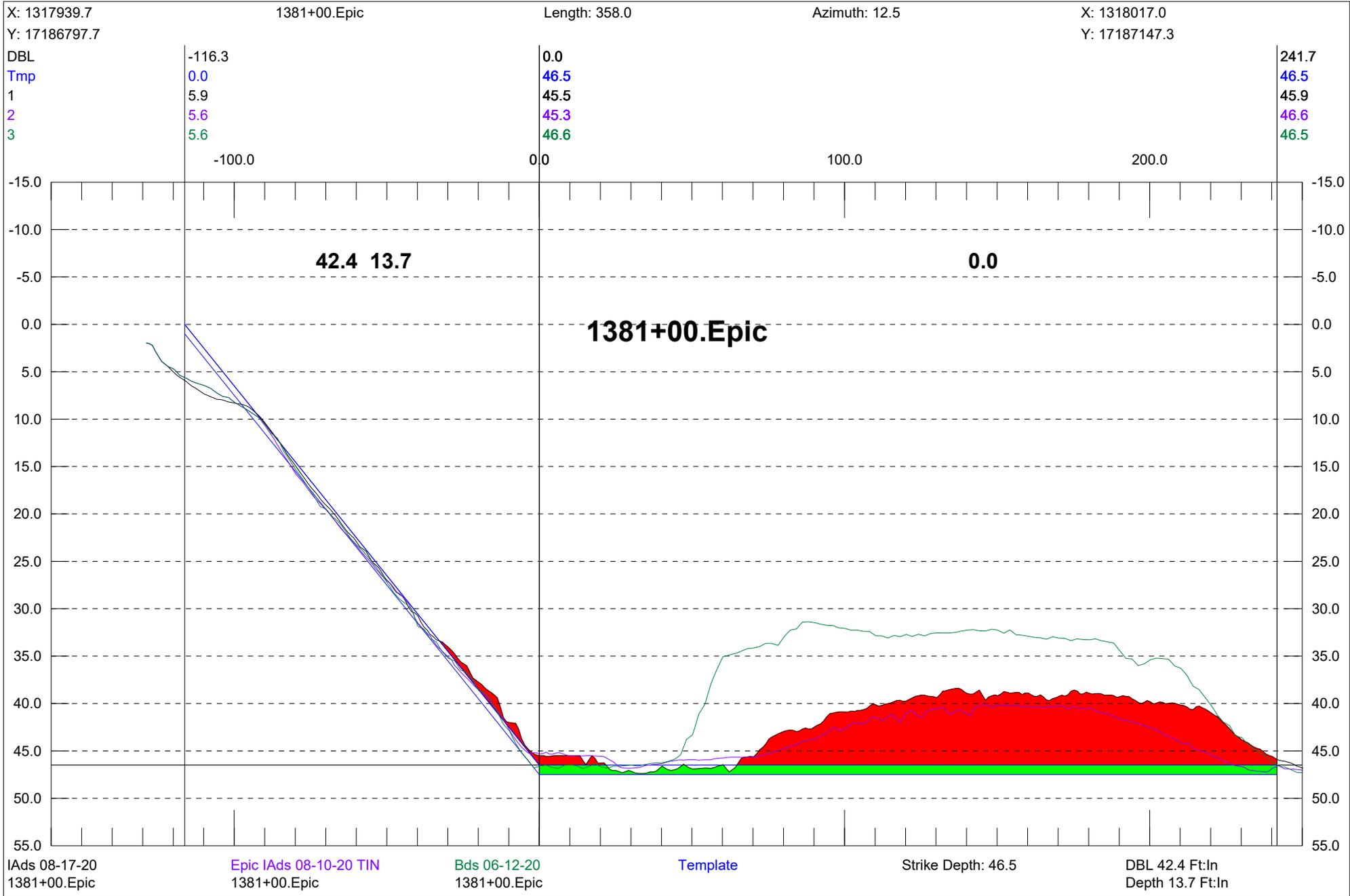
Sheet 15 Of 33	IAds 08-17-20	Epic IAds 08-10-20 TIN	Bds 06-12-20
Project			
Job			
Area			
Surveyor			
Date			
File	1379+50.Epic IAds 08-17-20 TIN	1379+50.Epic IAds 08-10-20 TIN	1379+50.Epic Bds 06-12-20 Hydro and RTK TIN B



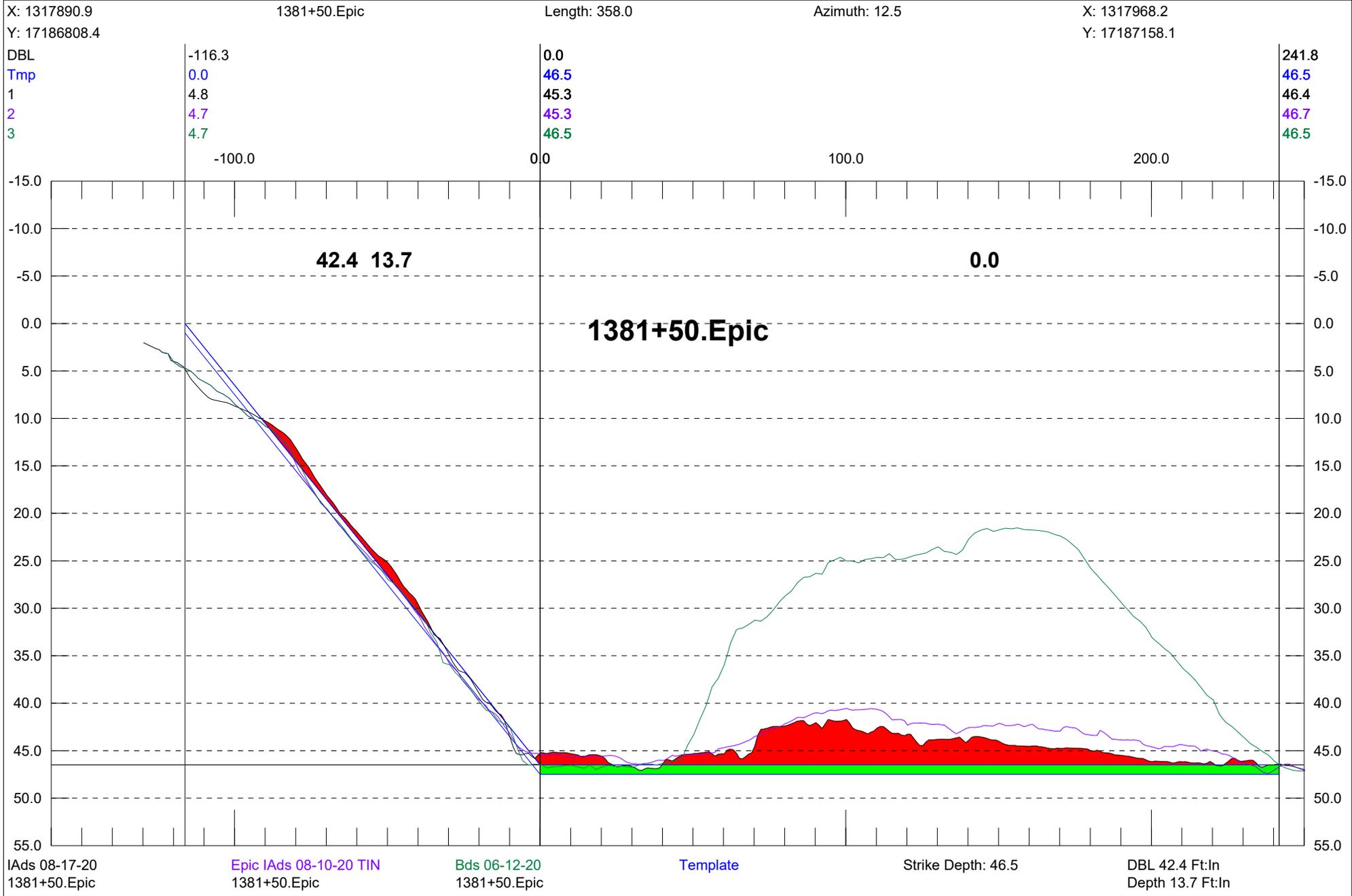
Sheet 16 Of 33	IAds 08-17-20	Epic IAds 08-10-20 TIN	Bds 06-12-20
Project			
Job			
Area			
Surveyor			
Date			
File	1380+00.Epic IAds 08-17-20 TIN	1380+00.Epic IAds 08-10-20 TIN	1380+00.Epic Bds 06-12-20 Hydro and RTK TIN B



Sheet 17 Of 33	IAds 08-17-20	Epic IAds 08-10-20 TIN	Bds 06-12-20
Project			
Job			
Area			
Surveyor			
Date			
File	1380+50.Epic IAds 08-17-20 TIN	1380+50.Epic IAds 08-10-20 TIN	1380+50.Epic Bds 06-12-20 Hydro and RTK TIN B

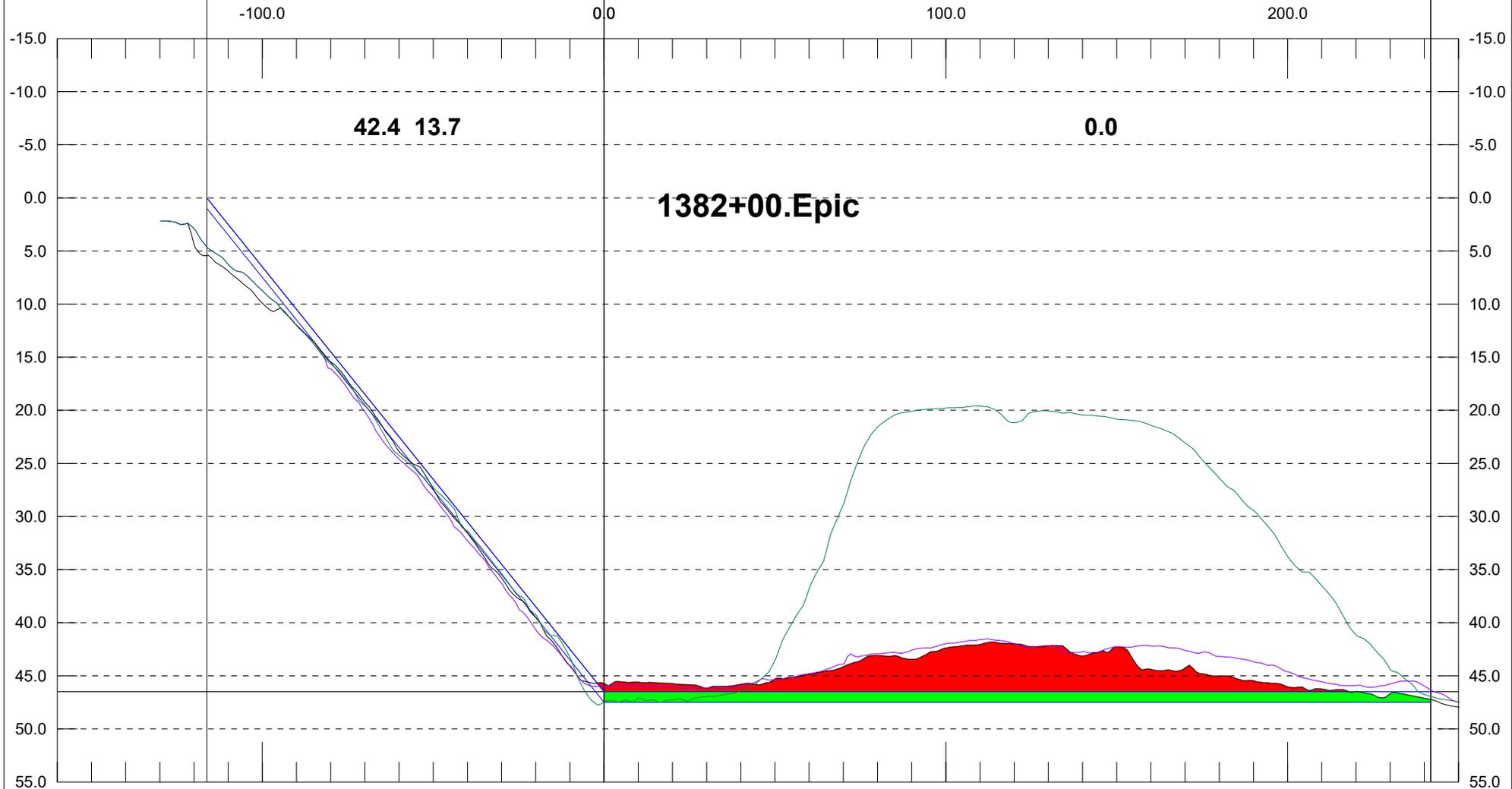


Sheet 18 Of 33	IAs 08-17-20	Epic IAs 08-10-20 TIN	Bds 06-12-20
Project			
Job			
Area			
Surveyor			
Date			
File	1381+00.Epic IAs 08-17-20 TIN	1381+00.Epic IAs 08-10-20 TIN	1381+00.Epic Bds 06-12-20 Hydro and RTK TIN B



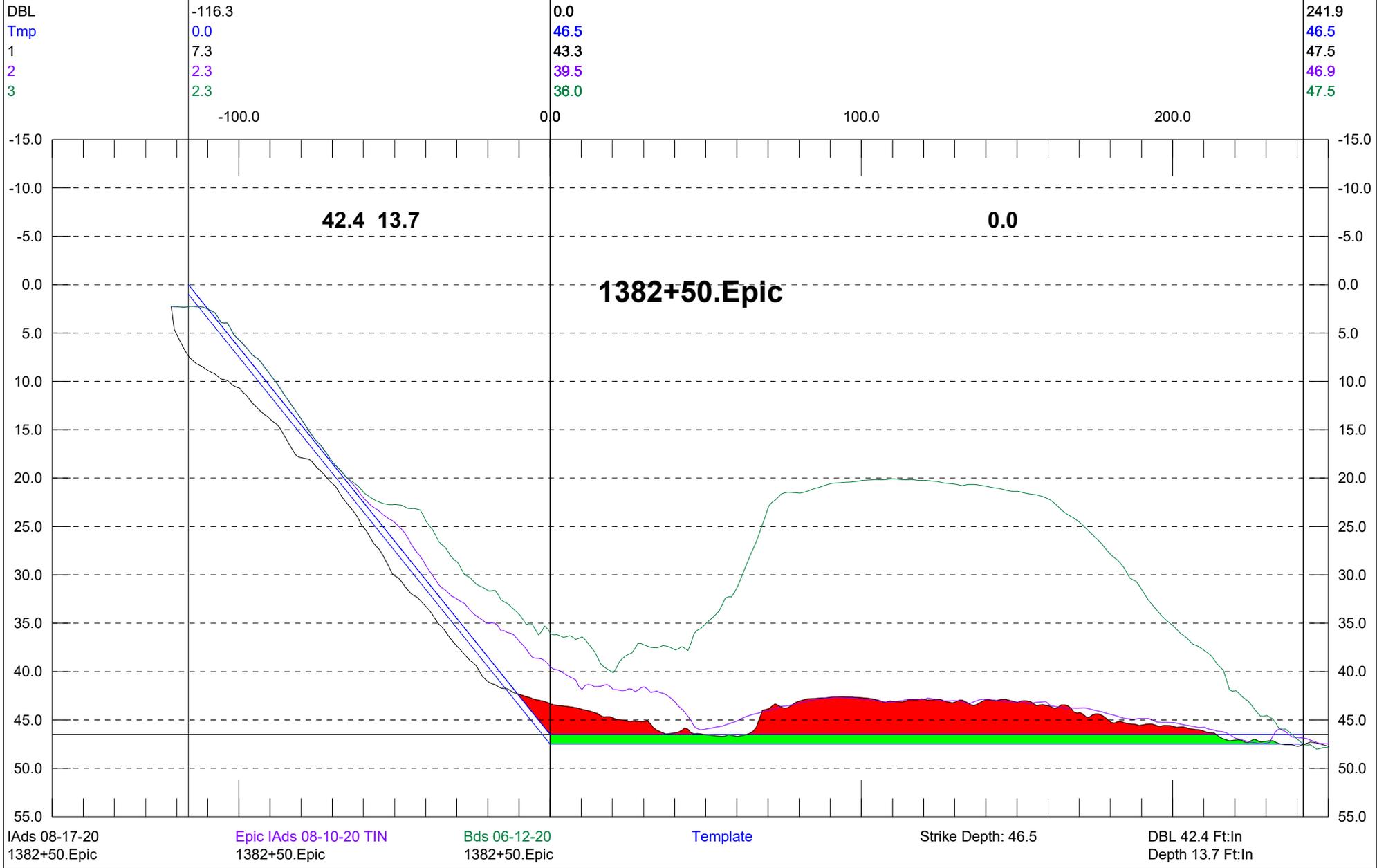
Sheet 19 Of 33	IAds 08-17-20	Epic IAds 08-10-20 TIN	Bds 06-12-20
Project			
Job			
Area			
Surveyor			
Date			
File	1381+50.Epic IAds 08-17-20 TIN	1381+50.Epic IAds 08-10-20 TIN	1381+50.Epic Bds 06-12-20 Hydro and RTK TIN B

DBL	-116.3	0.0	241.9
Tmp	0.0	46.5	46.5
1	5.4	45.7	47.2
2	4.6	46.0	46.3
3	4.6	47.5	46.9



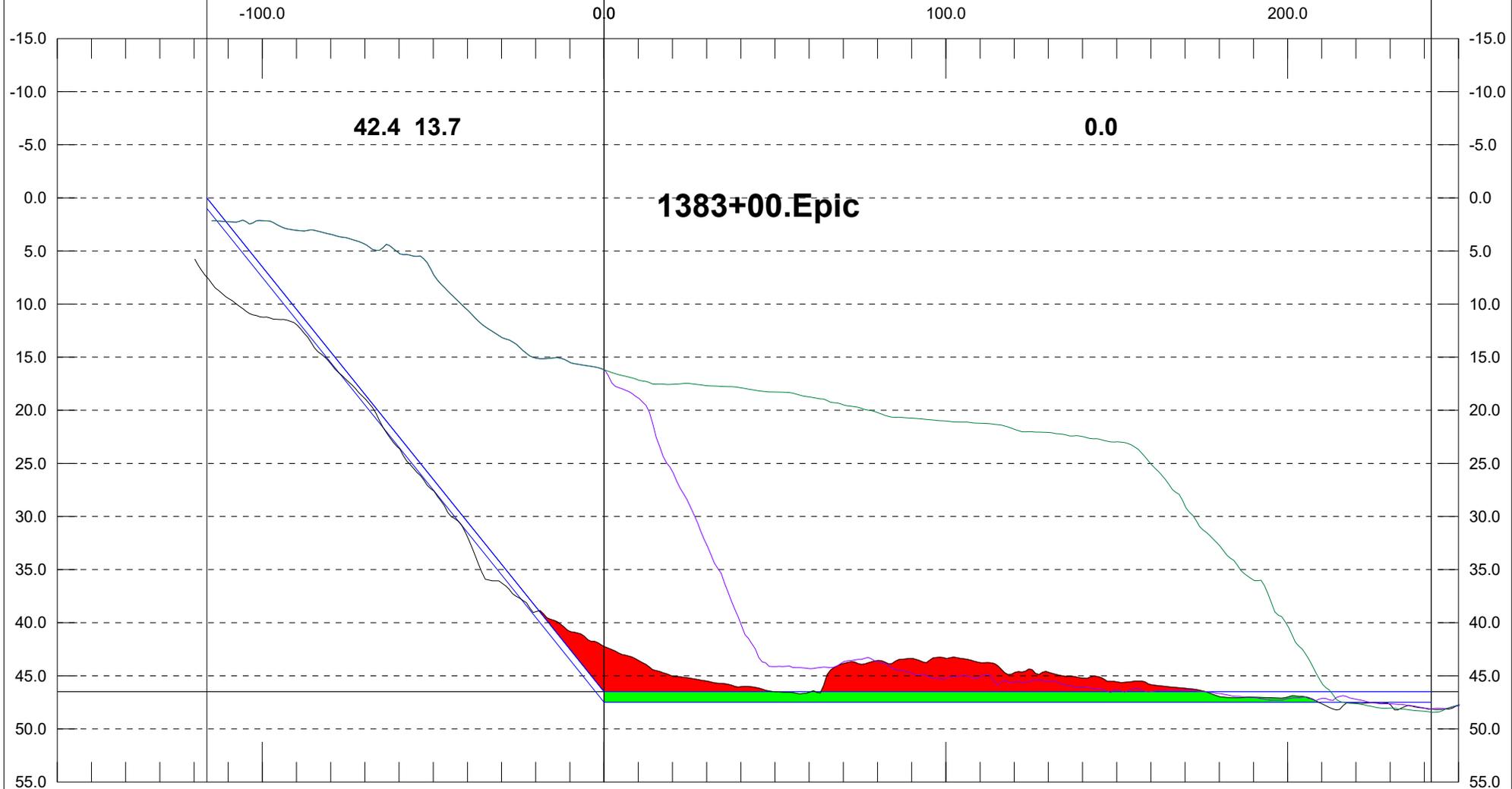
IAds 08-17-20      Epic IAds 08-10-20 TIN      Bds 06-12-20      Template      Strike Depth: 46.5      DBL 42.4 Ft:In  
 1382+00.Epic      1382+00.Epic      1382+00.Epic                     Depth 13.7 Ft:In

Sheet 20 Of 33	IAds 08-17-20	Epic IAds 08-10-20 TIN	Bds 06-12-20
Project			
Job			
Area			
Surveyor			
Date			
File	1382+00.Epic IAds 08-17-20 TIN	1382+00.Epic IAds 08-10-20 TIN	1382+00.Epic Bds 06-12-20 Hydro and RTK TIN B



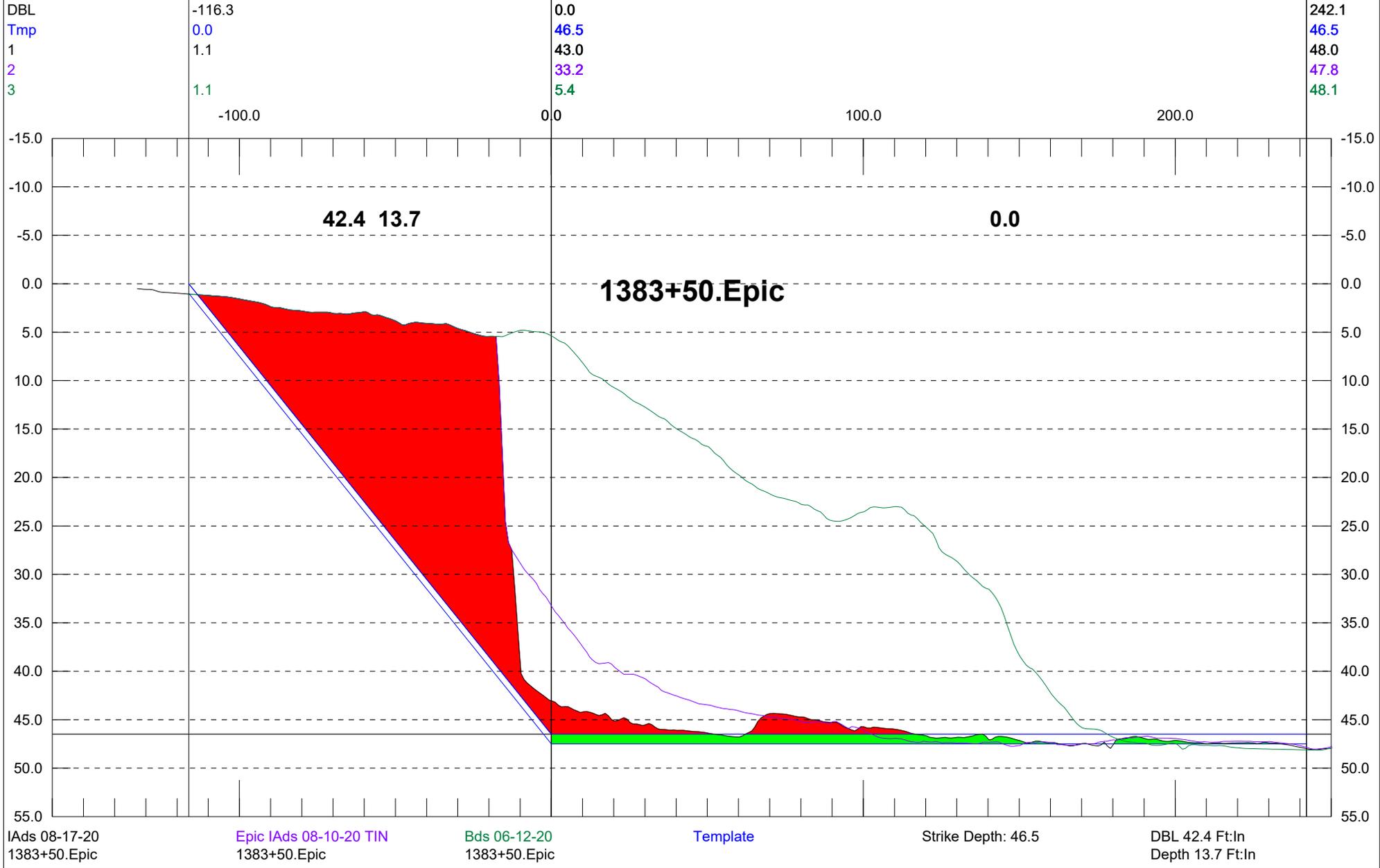
Sheet 21 Of 33	IAds 08-17-20	Epic IAds 08-10-20 TIN	Bds 06-12-20
Project			
Job			
Area			
Surveyor			
Date			
File	1382+50.Epic IAds 08-17-20 TIN	1382+50.Epic IAds 08-10-20 TIN	1382+50.Epic Bds 06-12-20 Hydro and RTK TIN B

DBL      -116.3      0.0      242.0  
 Tmp      0.0      46.5      46.5  
 1      7.5      42.2      48.1  
 2           16.2      48.1  
 3           16.2      48.4

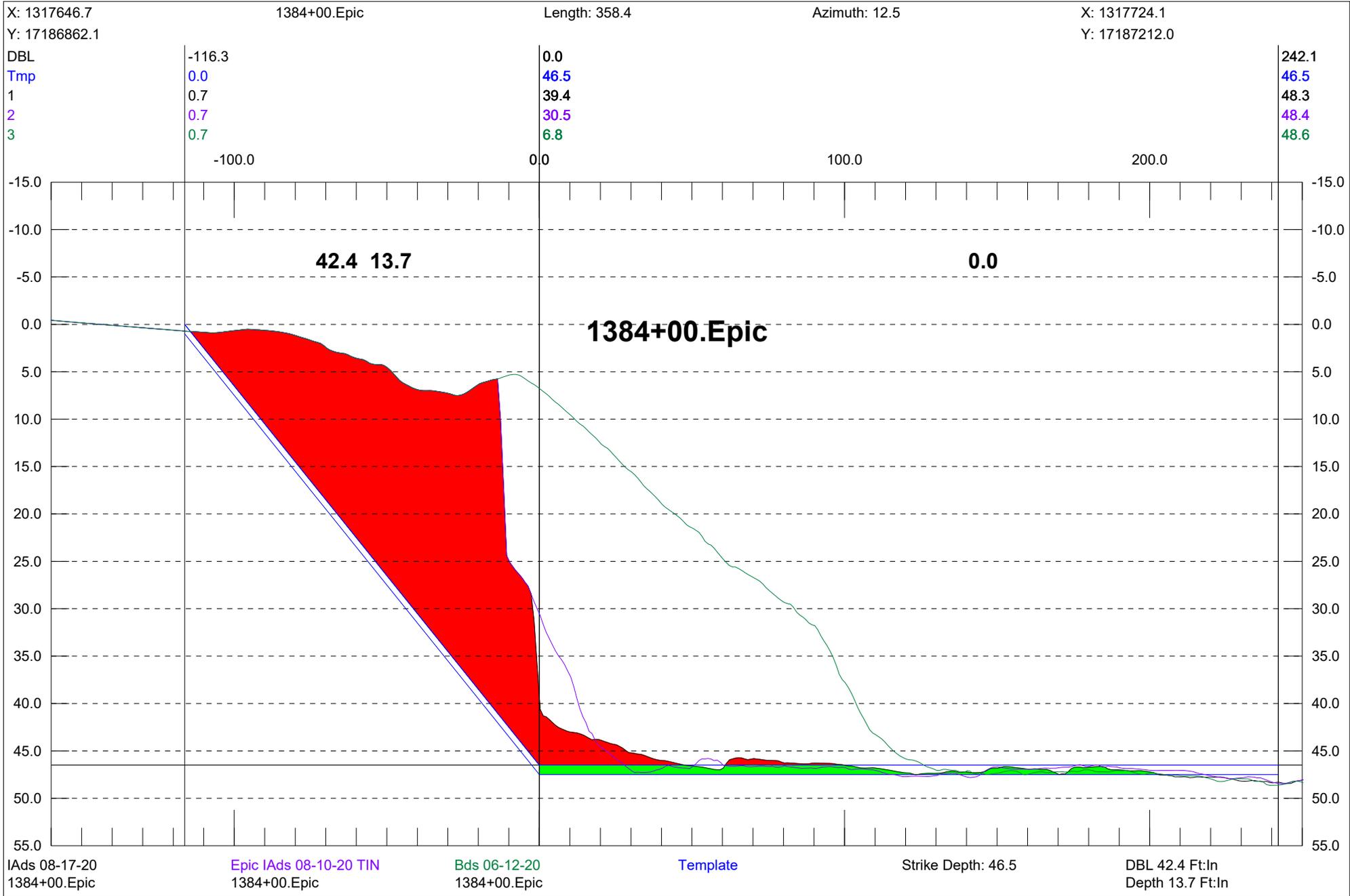


IAds 08-17-20      Epic IAds 08-10-20 TIN      Bds 06-12-20      Template      Strike Depth: 46.5      DBL 42.4 Ft:In  
 1383+00.Epic      1383+00.Epic      1383+00.Epic                Depth 13.7 Ft:In

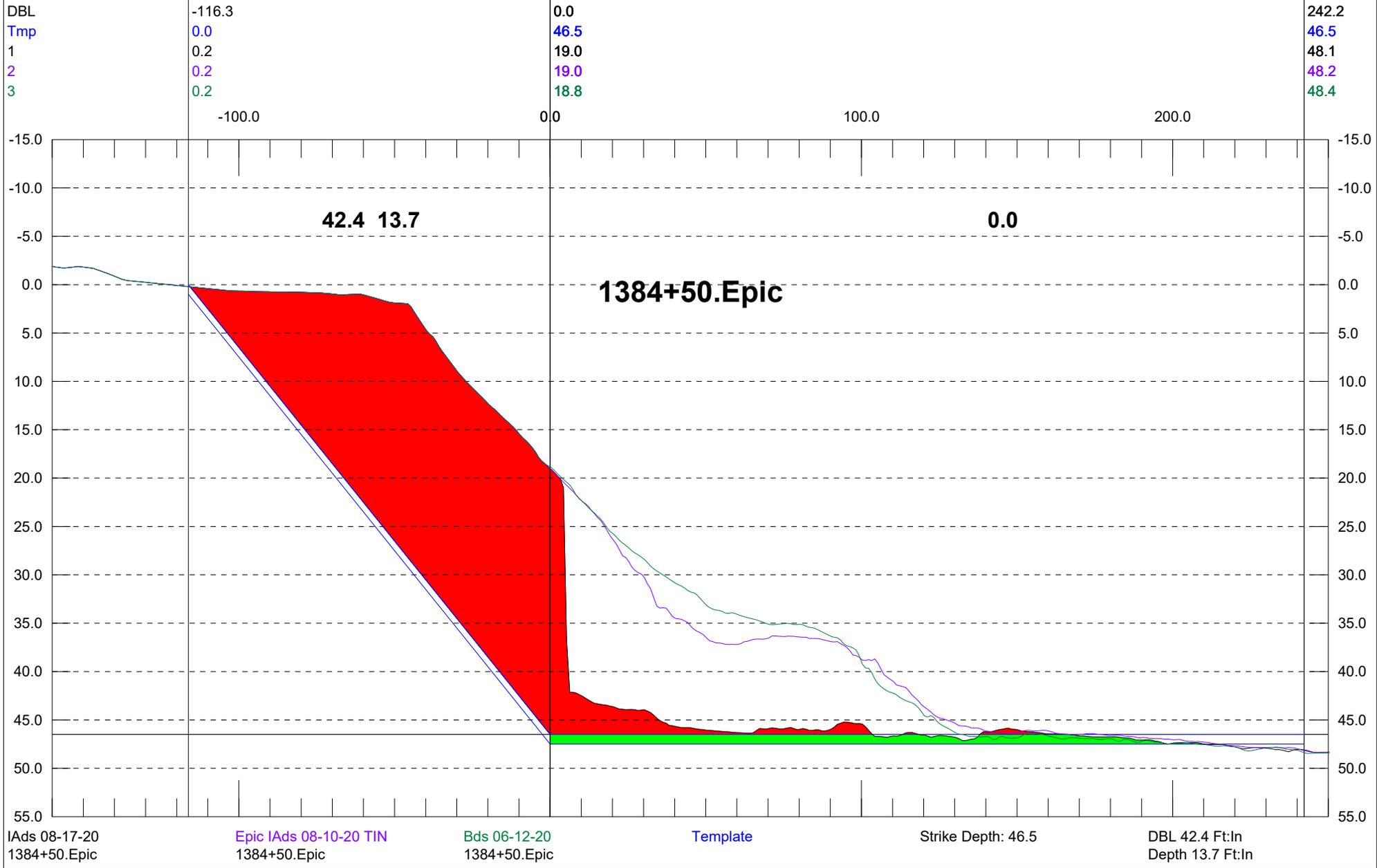
Sheet 22 Of 33	IAds 08-17-20	Epic IAds 08-10-20 TIN	Bds 06-12-20
Project			
Job			
Area			
Surveyor			
Date			
File	1383+00.Epic IAds 08-17-20 TIN	1383+00.Epic IAds 08-10-20 TIN	1383+00.Epic Bds 06-12-20 Hydro and RTK TIN B



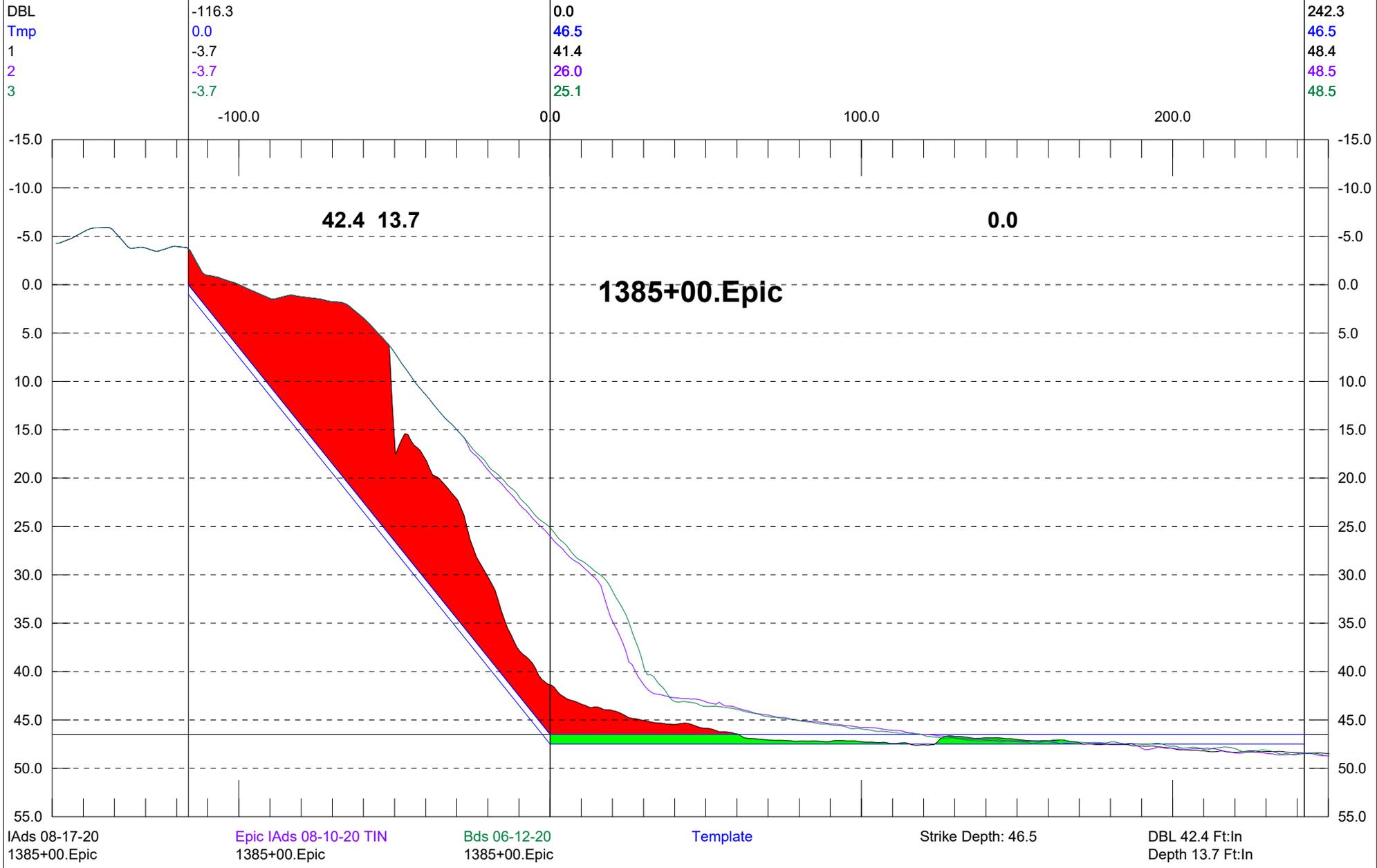
Sheet 23 Of 33	IAds 08-17-20	Epic IAds 08-10-20 TIN	Bds 06-12-20
Project			
Job			
Area			
Surveyor			
Date			
File	1383+50.Epic IAds 08-17-20 TIN	1383+50.Epic IAds 08-10-20 TIN	1383+50.Epic Bds 06-12-20 Hydro and RTK TIN B



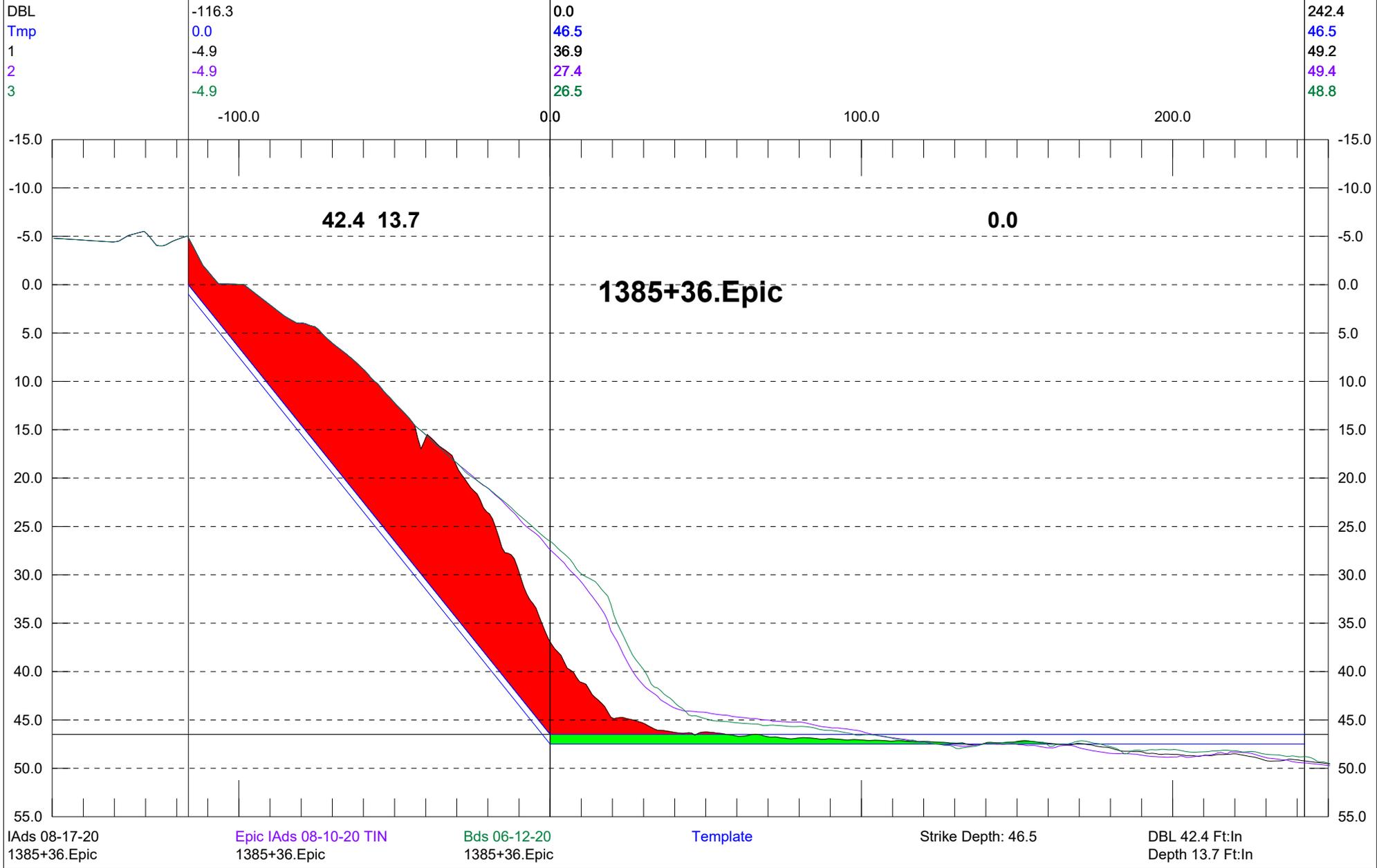
Sheet 24 Of 33	IAds 08-17-20	Epic IAds 08-10-20 TIN	Bds 06-12-20
Project			
Job			
Area			
Surveyor			
Date			
File	1384+00.Epic IAds 08-17-20 TIN	1384+00.Epic IAds 08-10-20 TIN	1384+00.Epic Bds 06-12-20 Hydro and RTK TIN B



Sheet 25 Of 33	IAds 08-17-20	Epic IAds 08-10-20 TIN	Bds 06-12-20
Project			
Job			
Area			
Surveyor			
Date			
File	1384+50.Epic IAds 08-17-20 TIN	1384+50.Epic IAds 08-10-20 TIN	1384+50.Epic Bds 06-12-20 Hydro and RTK TIN B

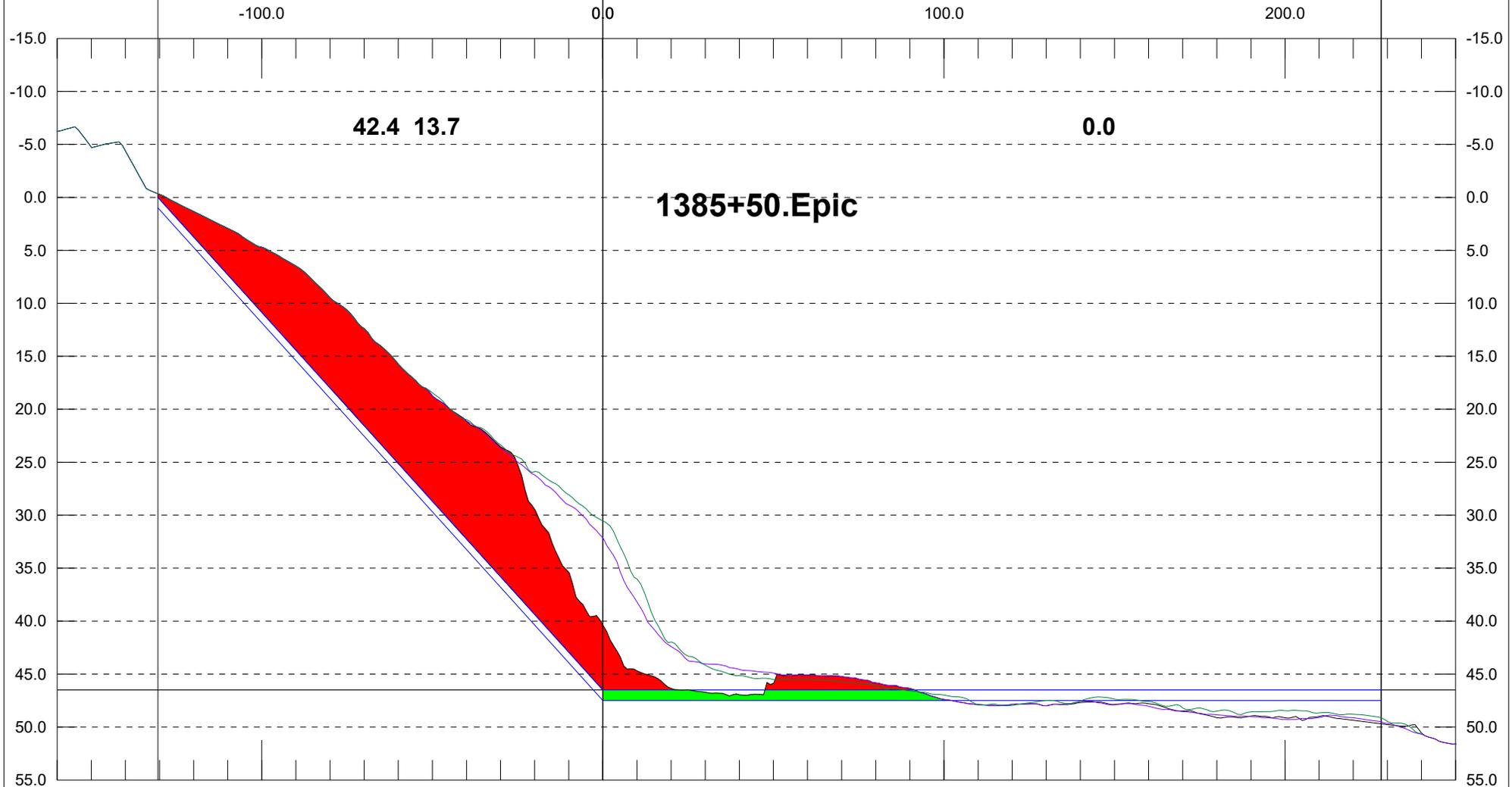


Sheet 26 Of 33	IAds 08-17-20	Epic IAds 08-10-20 TIN	Bds 06-12-20
Project			
Job			
Area			
Surveyor			
Date			
File	1385+00.Epic IAds 08-17-20 TIN	1385+00.Epic IAds 08-10-20 TIN	1385+00.Epic Bds 06-12-20 Hydro and RTK TIN B



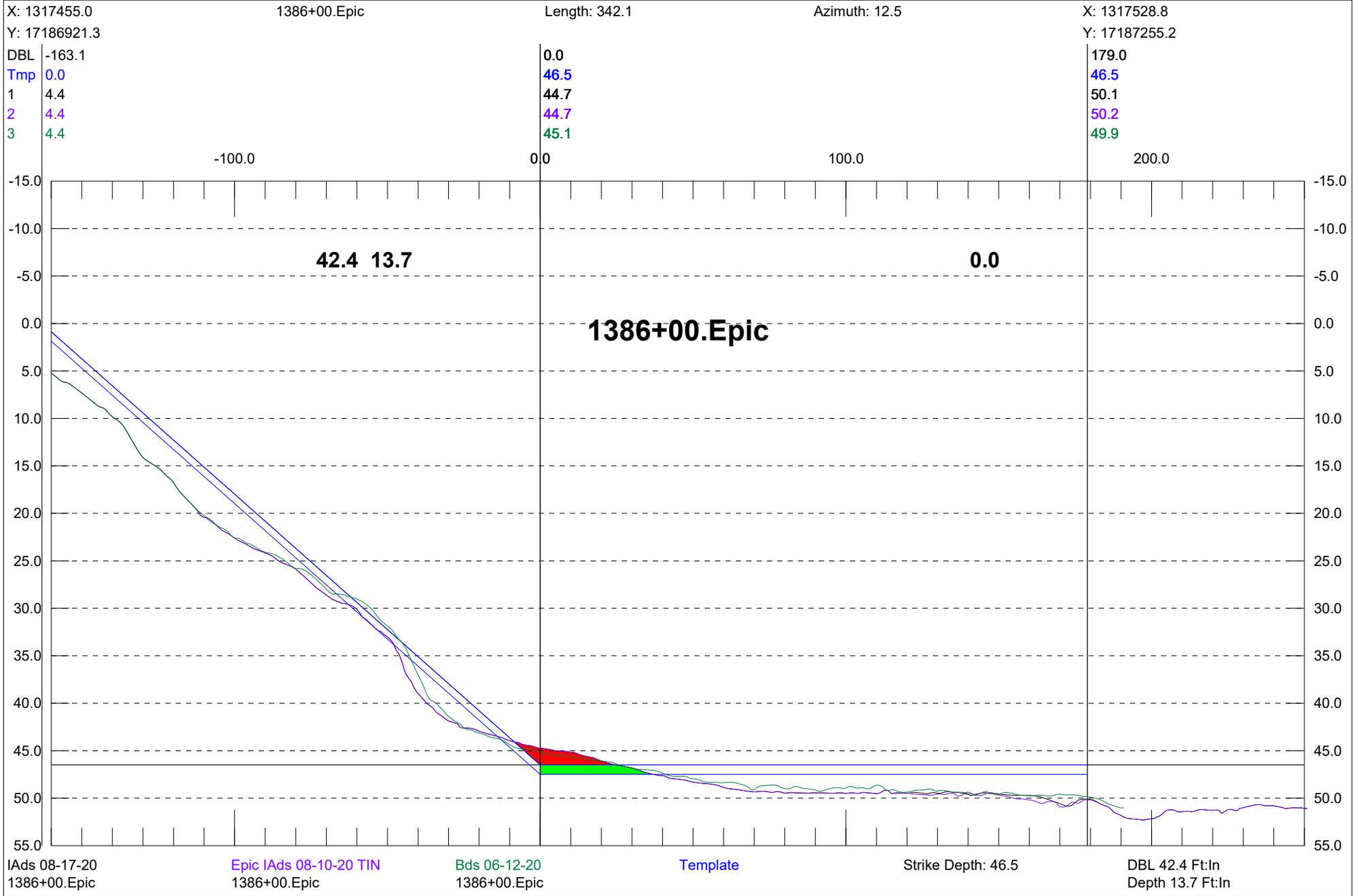
Sheet 27 Of 33	IAds 08-17-20	Epic IAds 08-10-20 TIN	Bds 06-12-20
Project			
Job			
Area			
Surveyor			
Date			
File	1385+36.Epic IAds 08-17-20 TIN	1385+36.Epic IAds 08-10-20 TIN	1385+36.Epic Bds 06-12-20 Hydro and RTK TIN B

DBL	-130.4	0.0	228.2
Tmp	0.0	46.5	46.5
1	-0.3	40.4	49.7
2	-0.3	32.1	49.5
3	-0.3	30.5	49.1



IAds 08-17-20      Epic IAds 08-10-20 TIN      Bds 06-12-20      Template      Strike Depth: 46.5      DBL 42.4 Ft:In  
 1385+50.Epic      1385+50.Epic      1385+50.Epic                     Depth 13.7 Ft:In

Sheet 28 Of 33	IAds 08-17-20	Epic IAds 08-10-20 TIN	Bds 06-12-20
Project			
Job			
Area			
Surveyor			
Date			
File	1385+50.Epic IAds 08-17-20 TIN	1385+50.Epic IAds 08-10-20 TIN	1385+50.Epic Bds 06-12-20 Hydro and RTK TIN B

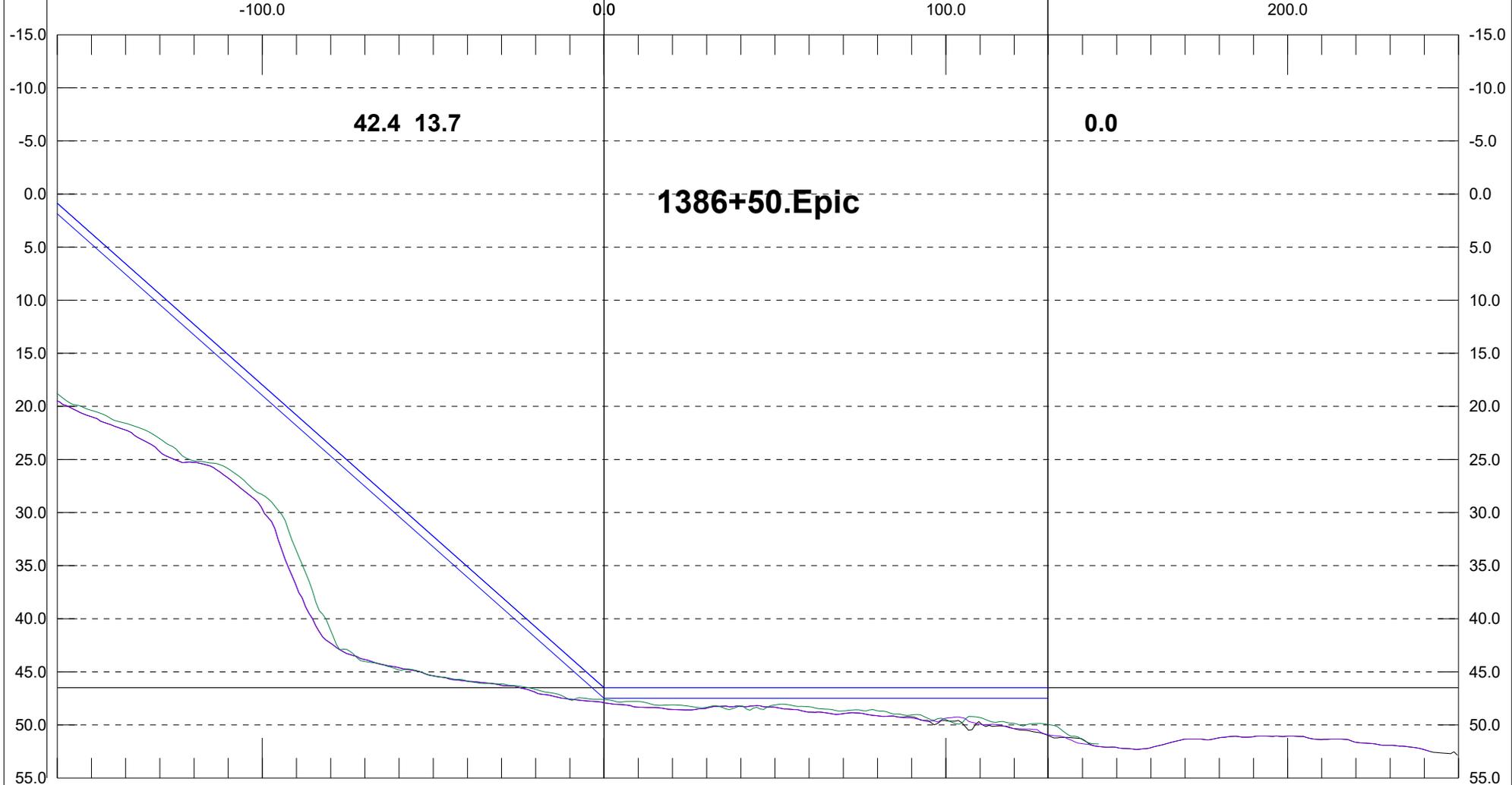


Sheet 29 Of 33	IAds 08-17-20	Epic IAds 08-10-20 TIN	Bds 06-12-20
Project			
Job			
Area			
Surveyor			
Date			
File	1386+00.Epic IAds 08-17-20 TIN	1386+00.Epic IAds 08-10-20 TIN	1386+00.Epic Bds 06-12-20 Hydro and RTK TIN B

X: 1317416.8      1386+50.Epic      Length: 292.9      Azimuth: 12.5      X: 1317480.0

Y: 17186980.1      Y: 17187266.0

DBL -163.1      0.0      129.8  
 Tmp 0.0      46.5      46.5  
 1 18.5      47.9      51.0  
 2 18.5      47.9      50.9  
 3 18.0      47.6      50.0



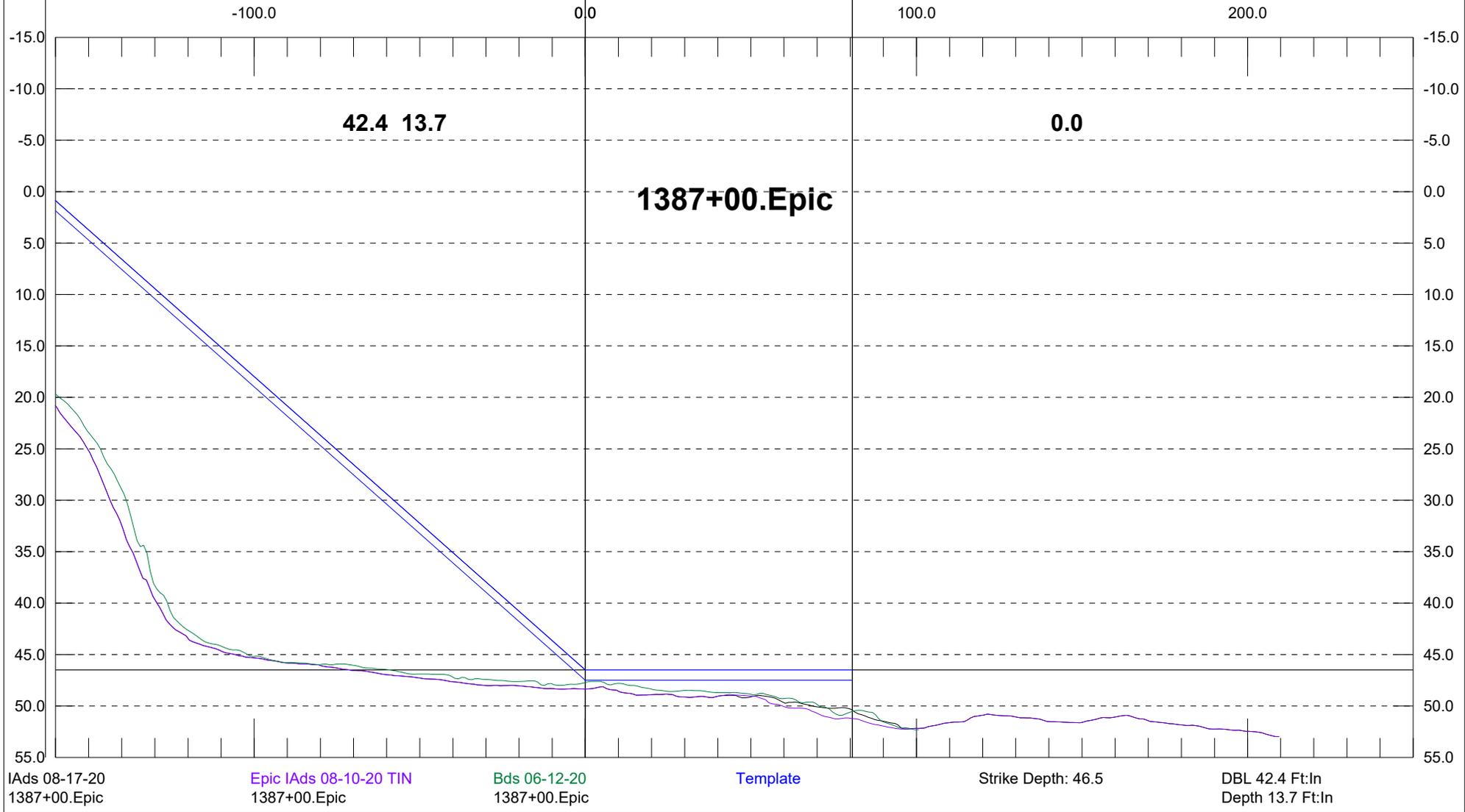
IAds 08-17-20      Epic IAds 08-10-20 TIN      Bds 06-12-20      Template      Strike Depth: 46.5      DBL 42.4 Ft:In  
 1386+50.Epic      1386+50.Epic      1386+50.Epic                Depth 13.7 Ft:In

Sheet 30 Of 33	IAds 08-17-20	Epic IAds 08-10-20 TIN	Bds 06-12-20
Project			
Job			
Area			
Surveyor			
Date			
File	1386+50.Epic IAds 08-17-20 TIN	1386+50.Epic IAds 08-10-20 TIN	1386+50.Epic Bds 06-12-20 Hydro and RTK TIN B

X: 1317378.6      1387+00.Epic      Length: 243.7      Azimuth: 12.5      X: 1317431.2

Y: 17187038.9      DBL -163.1      0.0      80.6      Y: 17187276.8

DBL -163.1      0.0      80.6  
 Tmp 0.0      46.5      46.5  
 1 19.8      48.3      50.4  
 2 19.8      48.3      51.2  
 3 18.8      47.7      50.5

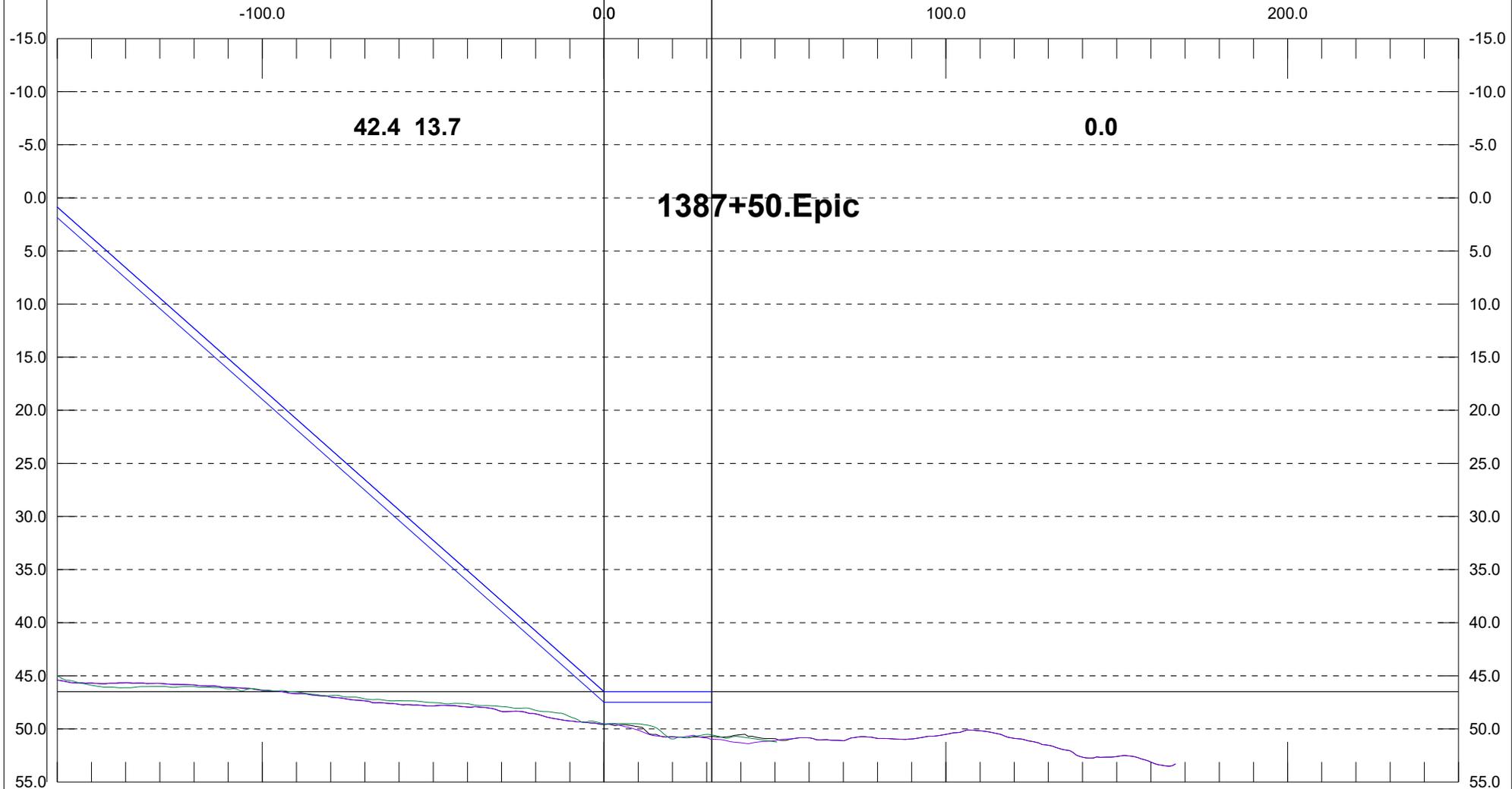


Sheet 31 Of 33	IAds 08-17-20	Epic IAds 08-10-20 TIN	Bds 06-12-20
Project			
Job			
Area			
Surveyor			
Date			
File	1387+00.Epic IAds 08-17-20 TIN	1387+00.Epic IAds 08-10-20 TIN	1387+00.Epic Bds 06-12-20 Hydro and RTK TIN B

X: 1317340.4      1387+50.Epic      Length: 194.5      Azimuth: 12.5      X: 1317382.4

Y: 17187097.7      Y: 17187287.6

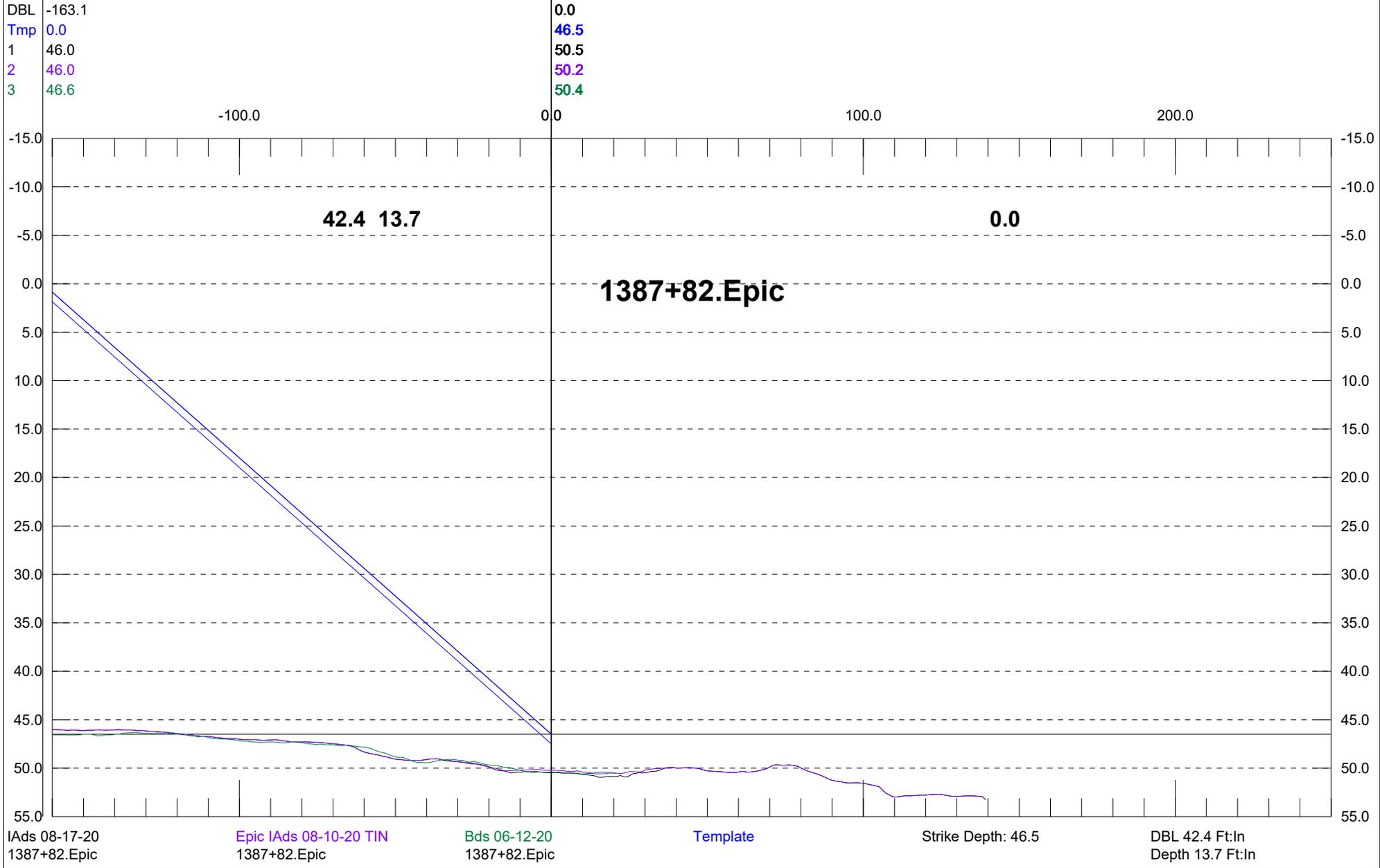
DBL -163.1      0.0      31.5  
 Tmp 0.0      46.5      46.5  
 1 45.3      49.6      50.7  
 2 45.3      49.6      51.0  
 3 44.2      49.5      50.6



IAds 08-17-20      Epic IAds 08-10-20 TIN      Bds 06-12-20      Template      Strike Depth: 46.5      DBL 42.4 Ft:In  
 1387+50.Epic      1387+50.Epic      1387+50.Epic                Depth 13.7 Ft:In

Sheet 32 Of 33	IAds 08-17-20	Epic IAds 08-10-20 TIN	Bds 06-12-20
Project			
Job			
Area			
Surveyor			
Date			
File	1387+50.Epic IAds 08-17-20 TIN	1387+50.Epic IAds 08-10-20 TIN	1387+50.Epic Bds 06-12-20 Hydro and RTK TIN B

X: 1317315.9      1387+82.Epic      Length: 163.1      Azimuth: 12.5      X: 1317351.1  
 Y: 17187135.3      Y: 17187294.5



Sheet 33 Of 33	IAds 08-17-20	Epic IAds 08-10-20 TIN	Bds 06-12-20
Project			
Job			
Area			
Surveyor			
Date			
File	1387+82.Epic IAds 08-17-20 TIN	1387+82.Epic IAds 08-10-20 TIN	1387+82.Epic Bds 06-12-20 Hydro and RTK TIN B