

Photo 1 – N123JN Mooney M20K wreckage debris locations on a Google Earth image.




Photo 2 - Main wreckage site indicating aft fuselage and propeller.



Photo 3 - Propeller



Photo 4 - Left wing exhibiting tree strike at outer section.



Photo 5 - Vertical and left horizontal stabilizer. (courtesy of FAA)




Photo 6 - Cockpit section indicating engine controls and instrument panel. (Courtesy of FAA)



Photo 7- Right separated outboard wing near initial impact site.




Photo 8 - Engine separated from the wreckage, leaning against a tree at the end of the debris field.