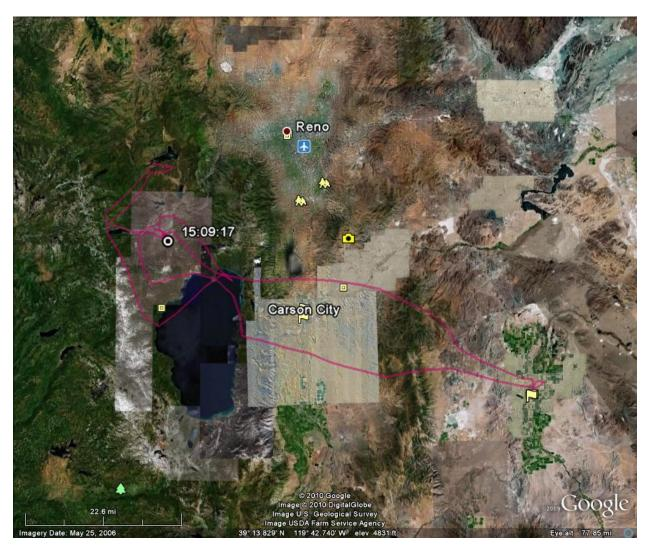
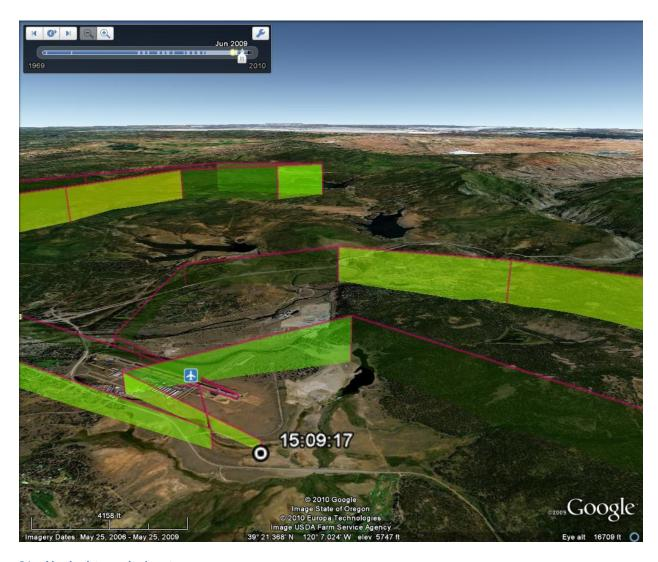


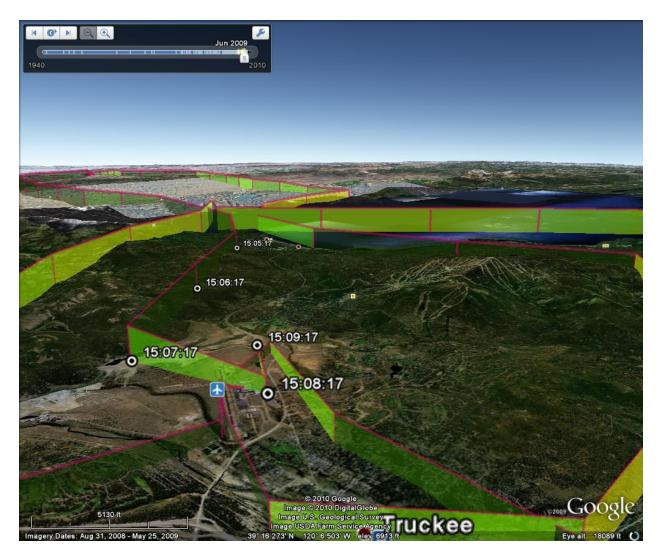
1 GPS data plot of ground track, ground speed, and altitude



2 GPS track overlaid on Google Earth image



3 Looking back towards airport



4 GPS track showing last point altitude