Specialist's Report – Attachment 1 ATC Radar Graphics

AIR TRAFFIC CONTROL

CEN18FA053

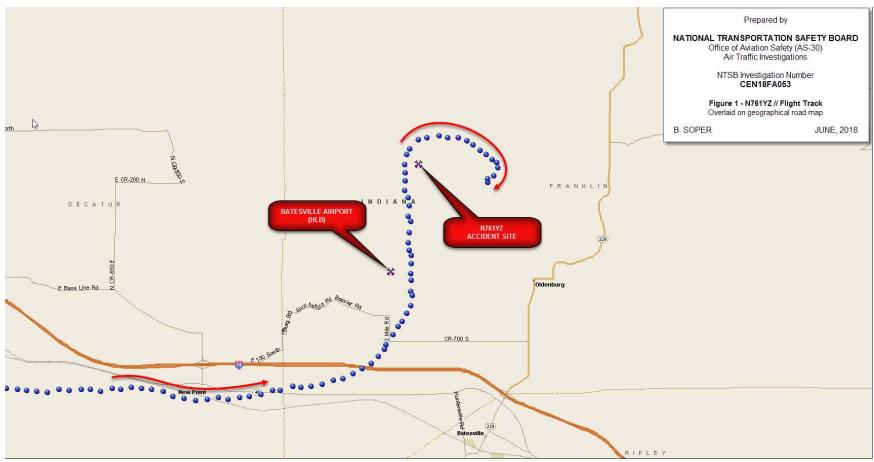


Figure 1. Radar flight track of N761YZ overlaid on a geographical road map with accident site and airport of intended emergency landing illustrated.

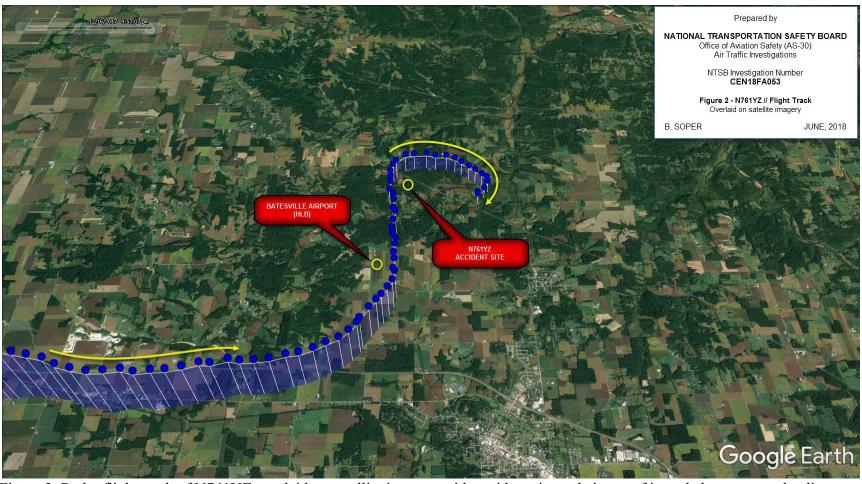


Figure 2. Radar flight track of N761YZ overlaid on satellite imagery with accident site and airport of intended emergency landing illustrated.

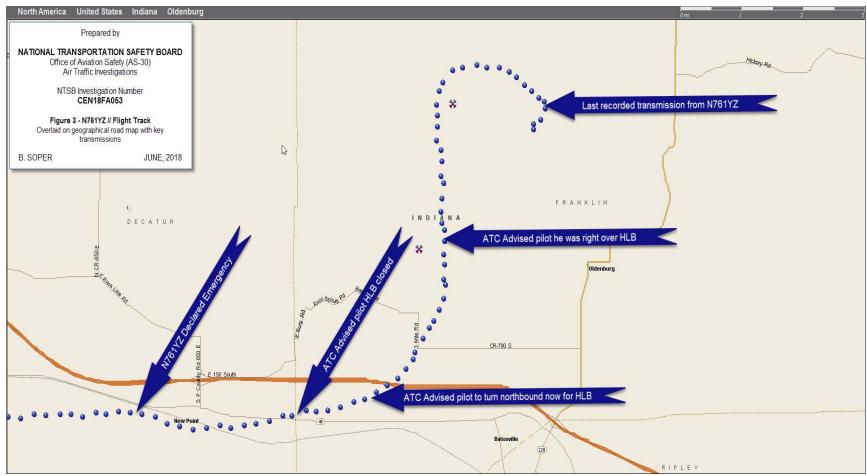


Figure 3. Radar flight track of N761YZ overlaid on a geographical road map with points of key transmissions illustrated.